# **County Council Of Howard County, Maryland**

2017 Legislative Session

Legislative Day No. \_\_\_\_\_\_

Resolution No. 95 -2017

Introduced by: The Chairperson at the request of the County Executive and cosponsored by Greg Fox

A RESOLUTION approving the urban renewal project for the Long Reach Village Center in Columbia pursuant to Section 13.1106 of the Howard County Code.

Introduced and read first time	By order Jessica Feldmark, Administrator
Read for a second time at a public hearing on 19	_, 2017.
,	By order Lessica Feldmark, Administrator
This Resolution was read the third time and was Adopted, Adopted with a	mendments, Failed, Withdrawn, by the County Council
on July 3, 2017.	
	Certified By Jessica Feldmark, Administrator

NOTE: [[text in brackets]] indicates deletions from existing law; TEXT IN SMALL CAPITALS indicates additions to existing law; Strike-out indicates material deleted by amendment; Underlining indicates material added by amendment


1	WHEREAS, the County's Urban Renewal Law is codified at Title 13, Subtitle 11 of the
2	County Code; and
3	
4	WHEREAS, an Urban Renewal Project is defined in the Urban Renewal Law as
5	including undertakings and activities of Howard County in an urban renewal area for the
6	elimination and for the prevention of the development or spread of slums and blight; and
7	
8	WHEREAS, pursuant to the Urban Renewal Law, on March 5, 2014 the County Council
9	approved County Council Resolution No. 22-2014 which declared that certain properties in the
10	Long Reach Village Center constituted a blighted area that needed to be rehabilitated or
11	redeveloped through an Urban Renewal Project, authorized the County Executive to acquire
12	certain real property in connection with the Project, and declared that the Project is necessary in
13	the interest of the public health, safety and welfare of the residents of the County; and
14	
15	WHEREAS, under the authority granted by Resolution No. 22-2014, the County
16	acquired property in the Village Center from Long Reach Village Associates, LLC, by deed
17	dated October 1, 2014, and recorded among the Land Records of Howard County, Maryland in
18	Liber 15841, Folio 184, and by deed dated February 20, 2015, and recorded among the Land
19	Records of Howard County, Maryland in Liber 16036, Folio 227 (the "Property"), containing
20	approximately 7.71 acres shown as shaded in the attached Exhibit A; and
21	
22	WHEREAS, an Urban Renewal Plan is defined in the Urban Renewal Law as a plan, as
23	it exists from time to time, for an urban renewal project, which plan shall be sufficiently
24	complete to indicate such land acquisition, demolition and removal of structures, redevelopment,
25	improvements, and rehabilitation as may be proposed to be carried out in the urban renewal area,
26	zoning and planning changes, if any, land uses, maximum density and building requirements;
27	and
28	
29	WHEREAS, the County has worked with the local community to establish a broad
30	vision and objectives in the ReImagine Long Reach Village Center Plan, including a goal of
31	soliciting private sector proposals with conceptual redevelopment plans; and

1	
2	WHEREAS, in December of 2016, the County issued a Request for Proposals (RFP)
3	inviting offerors to redevelop and purchase the Property and four proposals were submitted; and
4	
5	WHEREAS, an evaluation committee comprised of County personnel and individuals
6	representing the community, village board and business interests evaluated each proposal and
7	selected the proposal offered by Orchard Development Corporation to serve as the County's
8	plans for the urban renewal project; and
9	
10	WHEREAS, the project proposed by Orchard Development Corporation describes
1,1	conceptual plans for renewal that call for new ground-up redevelopment (rather than
12	renovation/reuse), a targeted mix of land uses, demolition, and future zoning changes that would
13	be required to develop the project; and
14	
15	WHEREAS, all aspects of the proposed development, including but not limited to the
16	number of units, square footage of space, and site layout, if approved, will be determined by the
17	Zoning Board through the Major Village Center Redevelopment Process, including the Village
18	Center boundaries, the design guidelines for the Village Center, a concept plan, and minima,
19	maxima, precise values, and specific requirements concerning, but not limited to, Village Center
20	Amenity Areas, building heights, parking, density, and permitted uses pursuant to Section
21	125.0.J5.d. of the Howard County Zoning Regulations; and
22	
23	WHEREAS, the plans proposed by the Orchard Development Corporation is mixed-use
24	with residential uses meant to enhance but not overwhelm other uses in the village center; and
25	
26	WHEREAS, the plans proposed by the Orchard Development Corporation are designed
27	to be a community focal point and gathering place for Long Reach Village; and
28	
29	WHEREAS, in accordance with Section 13.1106(a) of the Howard County Code, on or
30	about May 1, 2017, the County Council submitted the plans for the Urban Renewal Project to the
31	Department of Planning and Zoning for the Department's review and recommendations only,

1	and to the Planning Board for its review and recommendations only, which plans are attached as
2	Exhibit B; and
3	
4	WHEREAS, the Department of Planning and Zoning has prepared a Technical Staff
5	Report which includes its recommendation; and
6	
7	WHEREAS, on or about May 18, 2017, the Planning Board held a public meeting and
8	voted unanimously to recommend Council approval of the Urban Renewal Project based upon
9	the plans and the Department of Planning and Zoning technical staff report; and
10	
11	WHEREAS, on or about May 25, 2017, the Department of Planning and Zoning and the
12	Planning Board each submitted its recommendations to the County Council; and
13	
14	WHEREAS, a public hearing was held by the County Council on the proposed Urban
15	Renewal Project including the plans therefor; and
16	
17	WHEREAS, the plans for the Urban Renewal Project require that the developer, Orchard
18	Development Corporation or its subsidiary affiliate, take ownership of the Property pursuant to
19	the terms and conditions of a Purchase and Sale Agreement; and
20	
21	WHEREAS, the County Council is considering Council Resolution No.99-2017 in
22	conjunction with this Resolution to authorize the disposition of the Property to Orchard
23	Development Corporation or its subsidiary affiliate.
24	
25	NOW, THEREFORE, BE IT RESOLVED by the County Council of Howard County,
26	Maryland, this 3 day of, 2017, that the County Council hereby
27	approves the Urban Renewal Project for the Long Reach Village Center, consistent with the
28	plans therefor attached as Exhibit B and this Resolution.
29	

1	AND BE IT FURTHER RESOLVED, that the actions authorized by this Resolution are
2	declared to be in the interest of the public health, safety and welfare of the residents of Howard
3	County.
4	
5	AND BE IT FURTHER RESOLVED, that all aspects of the urban renewal plan,
6	including but not limited to the residential units, square footage of space, and site layout will be
7	determined by the Zoning Board through the Major Village Center Redevelopment Process,
8	including the Village Center boundaries, the design guidelines for the Village Center, a concept
9	plan, and minima, maxima, precise values, and specific requirements concerning, but not limited
10	to, Village Center Amenity Areas, building heights, parking, density, and permitted uses
11	pursuant to Section 125.0.J.5.d. of the Howard County Zoning Regulations, and the approval of
12	the urban renewal project for the Long Reach Village Center does not require, dictate, preordain
13	or imply any decision or action by the Zoning Board.

# EXHIBIT A



# Exhibit B

Proposal for the Redevelopment of Long Reach Village Center

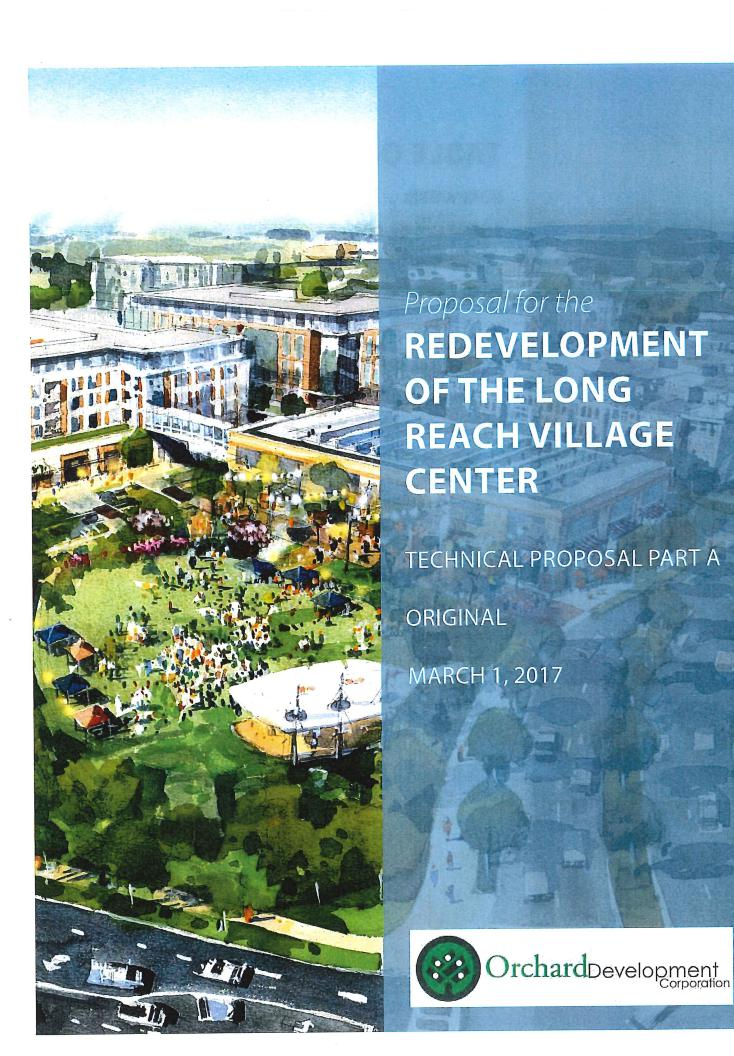
ReImagine Long Reach Village Center Proposed Plan

RFP Committee Recommendation

2012 Long Reach Village Center Master Plan

Timeline (list of key dates and planned schedule for redevelopment)

County Executive Request to County Council, dated April 26, 2017



# **TABLE OF CONTENTS**

FOREWORD3
SUMMARY OF PROPOSED DEVELOPMENT PLAN4  Economic Sustainability
PROPOSED DEVELOPMENT PLAN
THE DEVELOPMENT TEAM
TIMELINE24
CONCLUDING SUMMARY25
APPENDICES  Appendix I - Commercial Real Estate Market Maps  Appendix II - Letters of Support
Appendix III - Detailed Team Capabilities, Resumes, Experience & Additional Examples of Successful Developments

# **FOREWORD**

Ellicott City based Orchard Development Corporation is pleased to present a proposal to Howard County, Maryland for the redevelopment of the Long Reach Village Center. Orchard Development Corporation has assembled a team of design, development, financing, leasing and property management professionals with extensive experience in developing successful mixed-use real estate projects in Columbia, Howard County and across the country.

Our principal goal is for the redevelopment of the Long Reach Village Center to be the catalyst for revitalizing the surrounding neighborhood through the development of a vibrant and sustainable village center. The objectives that have been incorporated into our development plan reflect many components of the Relmagine Long Reach Village Center Proposed Plan, including Economic Sustainability, Connectivity, Community Spaces, and compelling Building and Site Design.

In the evolution of our plan, we were keenly sensitive to the fact that we are dealing with a neighborhood, not just a piece of real estate. Therefore, we established a set of guiding principles that were brought to bear and serve as a guide in our approach to the redevelopment of the Long Reach Village Center:

**First,** we will respect the concerns and wishes of the Long Reach Community. Orchard Development's standard protocol for every project is to engage the community and exchange ideas on how to best move forward. Our recent experiences with the Metropolitan and the New Cultural Center in Columbia are good examples of positive interaction with the neighboring communities. The center is the Village's focal point, its identity. Revitalized, it will not only be a place that serves area residents, it will generate new activity and become a point of pride for Long Reach and the greater Howard County community.

Second, the Village Center will be a redevelopment that will feature innovation in activity, design, and conservation.

 $\textbf{Third,} \ we \ propose \ to \ generate \ new \ employment \ opportunities \ through \ our \ building \ tenants \ and \ through \ our \ programs.$ 

**Fourth,** we will build an energy framework that will enhance the environment with a goal to make the Village Center energy self-sufficient. We will even explore the opportunity to export clean renewable electricity to our neighbors.

**Fifth,** we will create a fun place to go to visit and to live, collaborating with the Columbia Association, Howard Community College, Howard County Economic Development Authority, The ARC of Howard County, the Howard County Farm Bureau, Vantage House Senior Living Community and various arts organizations in the County.

Sixth, our emphasis will, as always, be on achieving high quality design.

Orchard Development Corporation looks forward to the opportunity for further discussion about our comprehensive and innovative development plan for the Long Reach Village Center.

# SUMMARY OF PROPOSED DEVELOPMENT PLAN

At the heart of Orchard Development Corporation's proposed development plan is the vision of a mixed-use center that can be both a focal point and anchor for the Long Reach neighborhood. It will offer live-work-play opportunities for existing residents as well as newcomers, and, it will have features that will make it a destination for greater Columbia and Howard County.

The revitalized Village Center will also include multigenerational housing, with both for-sale and rental options. The center will feature attractive and well -landscaped recreational and community gathering spaces for neighborhood use that will be accessible by foot, bike, public transportation and car. In fact, the Long Reach Village Center will be a transportation hub with a sheltered transit stop for buses, Uber/Lyft, bike racks and a shared bike station. Attractive and easily discernible wayfinding signage will also be integral to the overall redevelopment. The proposed redevelopment will conform with the existing New Town Zoning requirements, although an amendment to the Preliminary Development Plan will be required to include the proposed residential uses. The Village Center Redevelopment, Major process will be required to implement the proposed plan.

Our vision of the revitalized Long Reach Village Center begins with the demolition of the existing retail and office buildings, including the existing liquor store and deli, both of which are anticipated to re-locate into the a new retail building. The newly constructed buildings will have a mix of retail, office, for-sale townhomes, senior rental apartments, market-rate general occupancy rental apartments as well as new on-street and structured parking, in keeping with the principles of Traditional Neighborhood Development (TND). Also included in the development plan is a prominent plaza, an active vertical farm, and pedestrian links to the Long Reach neighborhood beyond.



# PROPOSED DEVELOPMENT PLAN

# **ECONOMIC SUSTAINABILITY**

The commercial success and long-term economic viability of the center owners and merchants is of paramount importance in the redevelopment of the Long Reach Village Center. The inclusion of new residential in the redevelopment is a key component in this success, as it will add significant numbers of customers within a short walking distance of those merchants. Also important is the inclusion of a large plaza/open space with welcoming features for gathering and recreation. The residential, commercial and plaza spaces as well as the adjacent neighborhood will be linked with connecting walkways and paths which will activate pedestrian and bicycle circulation throughout the day and evening hours.

Another key component in the long-term viability of the center is the right mix of commercial and retail tenants. With an abundance of food and retail options just a short drive away, the redevelopment of the Long Reach Village Center needs to fill a different need - a need that does not compete with these other uses. New offerings at Long Reach need to integrate into the project's surroundings, enhancing the village center experience for residents and visitors, again positioning the Long Reach Village Center as the focal point of the surrounding community.

In addition to the commercial elements of the village center, the Orchard Development team understands the importance of the current community uses and intends to retain an enhanced orientation to the Stonehouse, the CA Arts Center and the Interfaith Center. We will also re-locate the County Police sub-station within the new center. In particular, our proposed plan would open up access and visibility for the Stonehouse. Further, we have had preliminary conversations with the owners of two adjacent outparcels, the liquor store and deli, who have expressed interest in being part of the redeveloped center. We will also work with other current tenants in the center who may wish to be part of the redevelopment and insure a smooth transition for all, regardless of their ultimate objectives.

In terms of new retail uses, the focus will be on meeting the daily needs of the neighborhood such uses as carry-out or quick-serve food, pharmacy, medical uses, health and fitness, daycare, c-store, and other related services. The center currently features an active music and arts center which will provide synergy for compatible, proposed concepts such as a food incubator, possible culinary institute, and residential with marketing and amenities at least partially targeted toward artists. This approach will give the center a very distinctive character and serve as a generator of additional attention and interest from beyond the immediate community.

To better substantiate these suggested uses, we have analyzed the demographic and market statistics to target specific types of users, as reflected in the market area maps which can be found in the appendices.

# RETAIL MARKET POTENTIAL

Current retail offerings at the Long Reach Village Center are limited and do relate to convenience retail. This type of retail should remain the target; however, it should be brought into a more central location within in the project and expanded upon. Larger, destination-type retailers will not flourish in the Long Reach Village Center due to an abundance of similar offerings only minutes away (see Map #1 for regional overview of amenities).

# **DAYCARE FACILITY**

In analyzing the current population aged 0 – 4 years old and the location of current daycare providers surrounding the Long Reach Village Center, we believe that a new daycare or child-focused activity center is a viable option as part of the redevelopment. Further, this age group is expected to increase through 2021, as highlighted on Map #3 in the appendices.

### MEDICAL USE

Adding a medical component to the redevelopment of the Long Reach Village Center will not only provide a use that all could benefit from, but also brings visitors to the community who would support the project's retail and business components. The first medical map (located in Appendix II) shows where current medical providers are located, specifically area hospitals and community satellite centers affiliated with those hospitals. Within a 10 minute drive from the site, there is only one medical offering affiliated with St. Agnes Hospital. The second medical map shows the percentage of the adult population within the same 10 minute drive that have visited a doctor within the last six months. The highest percentages appear to be just north and west of the site; immediately surrounding the site, 73% to 77% of the population within that trade area have visited the doctors within six months.

We anticipate partnering with one of the area hospitals or larger healthcare providers to establish a location that offers physicians with multiple specialties. A successful example is Mercy Personal Physicians at Lutherville (MPPL). Located in a shopping center along the York Road Corridor in Lutherville, MPPL offers patients a variety of primary care services in one convenient, centrally-located doctors' office. Staff specializes in internal medicine, family medicine, and pediatrics, treating primary care conditions that range from the common cold and flu, to high blood pressure, high cholesterol, osteoporosis, and arthritis. Of course the facility at Long Reach could also offer urgent care if further investigation warrants.



Medical Partner Example (Left): Mercy Personal Physicians at Lutherville

# FOOD INCUBATOR AND/OR **CULINARY INSTITUTE**

Building on the creative arts that the Long Reach Village Center offers the community, we plan to create a food incubator and/or culinary institute that will be a unique compliment to the center. This concept was recently completed in the Remington neighborhood of Baltimore with R. House. Once an old Anderson Body Shop, R. House is now a 350-seat food hall featuring an assembly of 10 chefs in one location. A launch pad for chefs that dream of their own restaurant, R. House provides the community a variety of dining options, ranging from age-old family recipes to new takes on classic favorites. In the center of it all is a bar offering a full range of libations.

Remington is a known Baltimore destination for artists, entrepreneurs, nonprofits, and innovators. Working in conjunction with the Columbia Art Center, the Long Reach Village Center has the opportunity to be the same. To help further substantiate this suggested use, Map #6 looks at the percent of the population aged between 19 - 35, better known as "Millennials," in relation to the site. This age group is a driving force in the art community and supports ventures such as R. House. 23% of the State of Maryland's population are Millennials. Looking at the immediate area surrounding LRV, the percentage of the population that are Millennials is over 27%.

Additional retail uses such as an art supply store, book, and music stores will also further enhance the center's tenant mix.



Rendering of Williamsburg Homes Proposed Townhomes for Long Reach Village Center

# RESIDENTIAL

Asmentioned earlier, introducing a variety of new residential offerings to the village center will complement and support the retail and office uses by activating the center with pedestrians as well as vehicles throughout the day and evening. We propose a multigenerational mix of for-sale and rental residential. This would include 52 townhomes, 120 multifamily for seniors, and 132 multifamily for general occupancy. The high quality townhomes proposed by Williamsburg Homes will enhance the value of existing homes in the market area. Also, the RPRG market study included in the County's plan clearly supports 132 general occupancy rental units in the Village Center.

Although RPRG was bearish on age-restricted rental, our own experience with age restricted communities in the area challenges this finding. Our age-restricted community Selborne House of Dorsey Hall is in high demand and has been fully occupied for many years. To enhance the level of service and desirability of the senior residential, we are exploring a partnership with Vantage House Senior Living Communities to provide other services beyond independent living. Also, a standard amenity that we offer at all of our senior communities is free van service to area destinations that are not walkable, such as libraries, the mall, grocery store, and similar.

Most of the parking for the retail, office and multifamily would be accommodated in the structured parking garages. The large surface parking field which currently dominates the Long Reach Village Center would be a thing of the past.

# CURB APPEAL, MAINTENANCE AND COMMITMENT TO THE COMMUNITY

Another key component in the long-term success of the proposed Long Reach Village Center is that it must have an experienced team composed of owners, property managers and facility management who are committed to the highest possible level of maintenance, upkeep, curb appeal, customer service and safe surroundings for residents, shoppers, guests and the general public. Orchard Development Corporation has a track record spanning nearly 40 years of demonstrated quality care and maintenance of all of our communities and buildings. In addition, Orchard Development Corporation has made its corporate home in Howard County for these many years, and our Chairman as well as many executives and employees live in Howard County. Long Reach Village Center is part of home for us; making it the best that it can be and keeping it that way is part of our commitment to the community that we have supported in so many ways over the years.



The Metropolitan in Columbia, Maryland - Orchard Development Corporation; Building and Landscape Design by Design Collective, Inc.

# **CONCEPT PLAN**

# **EXISTING CONDITIONS**

The Long Reach Village Center is located in the heart of Columbia, Maryland, approximately 15 miles southwest of Baltimore City and 30 miles northeast of Washington, D.C.. Consisting of approximately 10 acres, the proposed development site is conveniently located adjacent to Route 175, a major arterial roadway that connects to U.S. Route 29 and MD Route 100. It is also situated a short drive from MD Route 32 and I-95, providing convenient access to Baltimore, Washington D.C., and nearby towns and communities.

Developed in the late 1970's, the Long Reach Village Center was once a hub for local residents, offering a grocer, shops, restaurants, and a variety of other neighborhood-serving tenants. Various civic spaces were developed to support the commercial center and provide additional conveniences for nearby residents. The Stonehouse, a neighborhood center integrated into the shopping center, is an example of one of the community resources that provides a diversity of banquet and conference spaces. The Columbia Art Center is a separate facility that offers a variety of visual arts classes for a wide-range of ages and interests. Nearby, off-site amenities include Long Reach Park, Long Reach Garden, Long Reach High School, and access to an extensive open space and trail network as well as public transportation.

With the growth of newer commercial centers nearby, a majority of the Long Reach Village Center experienced disinvestment and high vacancy rates. The Village Center became underutilized, incentivizing the opportunity for Howard County to designate 19+ acres as an Urban Renewal Area (identified in red on the facing page). As a result, the County purchased several properties, including the Village Center, that amounted to approximately 7.7 acres of total developable area (indicated as parcel #3 on the facing page).

The existing site offers a wide-range of opportunities for reinvestment. The proposed development plan will capitalize on the area's location and access to surrounding amenities, address previous planning studies and assessments, incorporate community input, and offer a mixed-use center that is vibrant, active, and innovative. The proposed master plan will be a catalyst for future investment and spur redevelopment opportunities for the entire Urban Renewal Area.





**Existing Site Photos** 





PROPERTY OWNERS - PROPOSED REDEVELOPMENT SITE							
#	NAME	ACREAGE					
1	LRVC Business Trustation (HHC)	1.39					
2	Nam Joon H	0.69					
3	Howard County MD	7.70					
4	Ko Sang Ki	0.47					
Total		10.25					

PROPERTY OWNERS - OUTSIDE PROPOSED REDEVELOPMENT SITE							
#	NAME	ACREAGE					
5	Gulzar LLC	1.40					
6	Columbia Association Inc.	0.69					
7	Columbia Association Inc.	5.16					
8	Celebration Church Inc.	1.77					
Total		9.02					



**Existing Site Plan** 


# PROPOSED BUILDING & SITE DESIGN

The envisioned Long Reach Village Center master plan has been designed as a mixed-use community that boasts a wide-range of office uses, retail services, and residential types that will serve and benefit the surrounding neighborhoods of Columbia. The proposed site design will exemplify the character found in traditional towns with walkable streets, sidewalks, parks, interconnected blocks, and high-quality architecture that will create an easily-accessible and desirable community.

At the heart of the Village Center will be a large community space that is anchored by an open lawn at the corner of Tamar Drive and Cloudleap Court. Surrounding the Village Green will be an ample selection of retail uses. To the west of the Village Green will be a two-story, mixeduse Market pavilion that will offer a food hall on the ground floor with medical office uses above. The Market will be an authentic, fresh food venue serving a diversity of culinary tastes and an attraction that will promote opportunities for the community to gather and enjoy the adjoining Village Green.

To the south of the Village Green is a five-story, mixeduse building that includes neighborhood-serving retail, a day care, a residential lobby, and kitchen incubator space along the ground floor. Above the retail podium will be market-rate apartments that offer amenity space, outdoor terraces, covered parking, and proximity to a newly designed dog park. At the southern end of the building, attached to the structured parking, will be a three-story, vertical garden that is tied to the kitchen incubator on the ground floor. Both will become feature elements within the community, offering local entrepreneurs resources and the space to slowly scale their business. The vertical garden will not only provide opportunities to grow food that will serve the local community year-round, but will offer a functional space to highlight the importance of sustainable farming, local food sources, and providing fresh, nutritious produce.

The mixed-use architecture will become a vital extension of the streetscape and landscape with a largely transparent ground floor that unites retail, amenity, and recreational uses with outdoor spaces they address. The proposed master plan promotes a dynamic environment that inspires innovation and brings together neighboring communities to a vibrant Village Center.

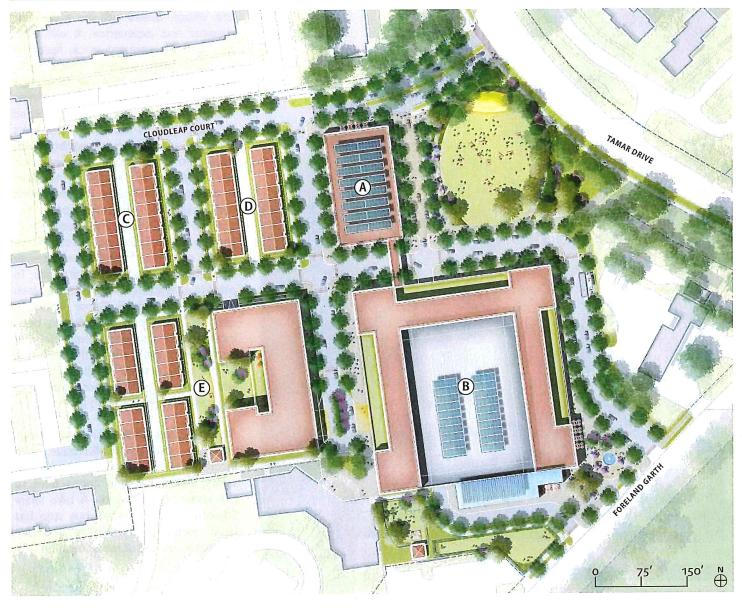


To the west of the Village Green will be a residential area that is characterized by an architecture and scale of development that is sensitive to the existing context. To provide a diversity of housing options, this area will include a mix of townhouses and senior housing in addition to the market-rate apartments that exist near the Village Green. These smaller, residential blocks will create a stronger street network, reinforcing existing connections, and create a pedestrian framework that links to broader community amenities that exist beyond the development site.

In addition to providing a stronger street network, reinforcing the area's defining character, and providing high-quality development, sustainable design practices will play an integral role in making Long Reach Village Center a unique and innovate place to live, work, and visit.

# PROPOSED DEVELOPMENT PLAN

DEVELOPMENT SUMMARY												
BLOCK	USE	AREA (Acres)	STORIES	BUILDING FO	OTPRINT (sf) RESIDENTIAL PROGRAM		PARKING REQ.	TOTAL PARKING PROVIDED	PARKING PROVIDED (STRUCTURE)	PARKING PROVIDED (SURFACE)		
				Floorplate	Total							
А	Retail Market Pavilion		2	17,500	17,500				88		762	0
	Medical Office			17,500	17,500				88			
	Retail		5	20,000	20,000				100			
	Incubator Space			20,000	20,000				100			
В	Multi-Family			39,000	156,000	132		Units	257			
	Vertical Garden			6,500	19,500							
С	Townhouses		3			16	52	Units	104			104
D	Townhouses		3	,		16		Units	0			0
	Townhouses		3			20		Units	0			0
E	Senior Housing		6	25,000	150,000	120		IL Units	90		92	0
TOTAL		10.25		145,500	400,500	304		Units	826		854	104



### PROPOSED COMMUNITY SPACES

The Long Reach Village Center master plan employs a strong pedestrian framework that links buildings with inviting public spaces, promotes a walkable and accessible community, and improves connectivity to adjacent parks, trails, schools, and neighborhoods. At the heart of the community will be a central Village Green to support retail users and provide opportunities to foster a sense of neighborhood identity and cohesiveness. A series of smaller, public spaces will be developed to include a community dog park, a public plaza, and a neighborhood mews, offering a wide-range of amenities and outdoor spaces for residents and visitors to gather and enjoy.



# Ground Floor Retail Incubator Space

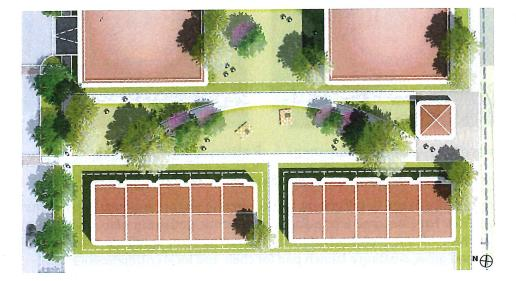
# Village Green

The Village Green will be a defining element and experience. It will serve as a primary amenity space, featuring an open lawn, seating, shade trees, and flexible space that can facilitate a range of passive and active recreation. The manicured green is highlighted bermed landscaped shoulders with native plantings, flowering trees, integrated stormwater management, and seating to establish a more conducive environment for those who live, work, and visit the space. The pavilion at the corner of Tamar Drive and Cloudleap Court anchors the Village Center, creates a strong, formal gateway and serves as a performance venue. To provide a transition and buffer between the heavily-traveled Tamar Drive, a densely landscaped setback has been incorporated along the east side with a shared-use path. Along the west side of the park, a small hardscaped plaza with one-way vehicular access provides services and opportunities for events.

Along all sides of the park, street trees, walkways, and crosswalks have been incorporated to promote pedestrian safety, walkability, and connections to the larger trail network. A bike share adjacent to the Village's bus stop has been included to further promote alternative modes of transportation.







# 2 Long Reach Plaza

Long Reach Plaza is a contemporary plaza, serving as a visible entry point and front door to Long Reach Village Center from Foreland Court. Positioned adjacent to the kitchen incubator and vertical garden, Long Reach Plaza will serve as a secondary hub for residential and village community life, promoting opportunities for gathering and social interaction. Long Reach Plaza will incorporate a sculptural water feature, a grove of shade trees, stormwater management, and intimate spaces with a variety of seating options. The plaza will be designed to provide flexibility for a wide-range of activities, including outdoor dining, seasonal festivals, and opportunities for academic engagement associated with the vertical garden and incubator space.

# **1** Long Reach Dog Park


Long Reach Dog Park offers an off-leash play area for Long Reach residents' dogs. The design illustrates an optimal layout and amenities. Specific design elements will include: a safe and accessible site location with close proximity to parking, shade, a 4-foot high fence partially concealed by a dense hedge and equipped with a double-gated entry, durable, long-wearing surface material, a potable water source, park furniture, and informational signage.

# 4 Long Reach Mews

Long Reach Mews is a linear public green that provides a long axis, visually connecting the residential area of Long Reach Village Center to the existing Cultural Art Center. This tranquil greenway creates visual interest through an informal landscape, incorporating native plantings, regularly spaced ornamental trees and shrubs that define frontage adjacent to residential, and a paved walkway. The design of this space will integrate and complement the neighborhood context, ehancing the community's pedestrian network.

### **PRECEDENTS**









# Vertical Garden - Vertical Harvest | Jackson, Wyoming

Vertical Harvest is one of the world's first vertical greenhouses providing locally grown, fresh produce to nearby communities year-round. Utilizing vacant land adjacent in an effort to screen an existing parking garage, this greenhouse stands three stories tall and contains 13,500 square feet of space. The structure's footprint currently uses 1/10 of an acre, growing approximately 5 acres of traditional agriculture each year. Vertical Harvest not only provides a unique source for local food, but is a model for integrating innovate employment strategies, providing jobs, internships, and educational opportunities for residents with intellectual and physical disabilities.












# Market Pavilion Buildings - R House<sup>1</sup> & Belvedere Square<sup>2</sup> | Baltimore, Maryland Union Market<sup>3</sup> & Boilermaker Shops<sup>4</sup> | Washington, DC

Market pavilion buildings have gained a resurgence in the development world, offering visitors and nearby residents a unique shopping and dining experience. They have become a popular and authentic gathering place that infuse interesting spaces with a wide-range of culinary offerings and experiences. Market pavilion buildings also provide unique opportunities for businesses to scale and grow, creating a launch pad for chefs and local entrepreneurs.









# Multi-Family Housing - The Metropolitan | Columbia, Maryland

Design Collective recently completed with The Howard Hughes Corporation, Kettler, and Orchard Development on the first phase of new development in Downtown Columbia that includes approximately 375 'Class A' rental residential units and over 14,000 square feet of retail space. This first phase of development is part of a larger development plan that will provide up to 13 million square feet of net new density consisting of approximately 5,500 residential units, five million square feet of office, one million square feet of retail and up to 640 hotel rooms.









# Senior Housing - The Selborne House at Dorsey Hall | Ellicott City, Maryland

The Selborne House at Dorsey Hall is an affordable independent living community completed with Orchard Development. The development has 120 one-bedroom units, including 8,000 SF of common space with offices, a multi-purpose lounge, library, hobby rooms, and a medical exam room. A beautiful landscaped courtyard located behind the facility overlooks wetlands full of wildlife. This project was recognized by the National Association of Home Builders as one of the nation's best senior housing communities.

# SUSTAINABILITY & GREEN DESIGN

Our vision for the proposed redevelopment of the Long Reach Village Center is to create a truly sustainable mixed-use redevelopment. We have taken a village-centric approach that integrates net positive energy along with other innovative discussed below which include vertical farming strategies and a state of the art food/tech incubation space all in concert with new multigenerational residential.


Our objective for the new Long Reach Village Center is to achieve the highest levels of sustainability and design for the site. Energy infrastructure plans anticipate achieving both "net-positive" energy and a LEED Platinum rating. The Long Reach Village Center will be designed to produce more power than it uses, to bring clean energy and greater reliability both to on-site operations and to share with community stakeholders. This can be achieved through a strategic combination of energy efficiency, automated building control systems, geothermal heating and cooling, solar electric power, battery storage, and the conversion of organic food waste. Together this systems approach will establish a site that offers low utility costs for all tenants, while providing higher power quality, sustainability, reliability, and resilience to system disruptions on the wider energy grid. The additional clean and affordable power of between 1-3 MW will be offered to surrounding community commercial/institutional users as well as LRVC residents, through well-structured contractual partnership arrangements.

Building a strong backbone of clean and resilient on-site energy resources will also support Howard County's wider emergency response capabilities. The Long Reach Village Center will be designed to integrate microgrid capacities, including co-generation and battery storage to enhance the reliability and resilience of the site, allowing it to remain operational even when the wider regional electric power grid fails. This strategy will explore developing a community district loop for heating and cooling distribution, as well as decentralized strategies for onsite power generation resources. The economics of such a system will also be enhanced by integration of nearby energy loads like adjacent athletic facilities (Columbia Association's newly planned tennis bubble) and Long Reach High School, providing both clean energy and greatly enhanced system reliability. In recent years, major utilities including BGE / Exelon have also offered strong public support for incorporation of Microgrid projects into the regional energy distribution grid, to

add resiliency and community benefits. Long Reach is a desirable community to host such infrastructure because of the high school, gas stations, and community meeting spaces, along with residential housing. All of these stakeholders will benefit along with Howard County, through improved affordability, reliability and resilience.

Our team has a great depth of experience in working with government, businesses and communities on similar strategies for alternative energy systems including net positive energy solutions.

Key features of this sustainable and resilient energy infrastructure design will include exploration of the following technologies and design approaches, with a careful emphasis on integration of financial modeling and early integration within core planning efforts to ensure strongly positive economics. These systems include the following: passive design; energy efficiency in the areas of high performance HVAC, lighting and the building envelope; controls systems; power generation including solar PV, natural gas fuel cell and biomass system; power storage and distribution; heating; geothermal; and tax credits and incentives, utilization of the County's recently passed PACE (Property Assisted Clean Energy) legislation and leverage Sustainable Community Designation.
















# **INNOVATIVE REDEVELOPMENT FEATURES**

# FOOD & TECHNOLOGY INCUBATOR/ TRAINING CENTER

In evaluating innovative approaches to the redevelopment of the Long Reach Village Center and potential uses to be included in the center, we learned that many Howard County businesses are traveling as far as Bethesda for a co-working kitchen, only to drive back to Howard County to sell and share their products.

This led our team to the conclusion that a food and tech incubator would fill a tremendous unmet need and provide a unique focal point for the new center. Such a facility would provide a hub for the region's food product entrepreneurs, agricultural and technology community. The proposed 25,000 sq. ft. state-of-the-art facility acts as a cross-functional kitchen, dining and co-working space for operations and innovation for entrepreneurs in the food processing, agriculture and technology industries. Currently, there are numerous food entrepreneurs in the region that are in need of a co-working kitchen space. Many are either exceeding the \$25,000/year revenue maximum (for in home production) do not meet FDA compliance requirements, or simply cannot meet growing demand due to the limitations of their existing capacity.

Additionally, many stakeholders, including University of Maryland Howard County extension office, could make very good use of our site as a demonstration space for their programming. UMD also sees our facility as a resource for reducing food waste for local farms as it can be frozen and preserved for distribution to local food banks and community organizations.

# Commercial Kitchen Co-Working Space

» A 10,000 sq. ft. with five state of the art cooking stations (1 allergy free designated) within a thriving Columbia environment. Our facility will offer amazing value to all food-oriented entrepreneurs and community organizations in the Baltimore/D.C. Region

# **Co-Packing Facility**

» Our 10,000 sq. ft. Co-Packing Facility will act as a cross functional logistics center for the region's food entrepreneurs prep and packaging needs. We aim to act as a supportive infrastructure to the agricultural and packaging ecosystem.



# **Training Center - Workforce Development**

Our partnership with the Howard Community College as well as Power52, 501 (c)(3) and the expectation of NCCER accreditation in June of 2017 offers a 5,000 sq. ft. state of the art career training center. Subject matter will cover financial literacy, traditional trades, solar + energy efficiency training and agricultural technology. With a "student-tomentor loop" we offer the community a center that builds true skills and value into Power52 participants.

### Micro-store fronts

» These are planned as cross functional "stationary food truck" style storefronts offering a showcase space for custom food, beverage and art combinations. These spaces will accentuate the amenity focal point.

### VERTICAL FARM

The integration of clean natural food growth within a vibrant village center development, offering healthy local produce 365 days a year, is another innovative feature that we believe would be well received by the community and would further establish the reimagined Long Reach Village Center as a compelling destination. As discussed above in the description of the Concept Plan, the vertical farm will be located on the south side of the parking structure.

Urban agriculture is taking shape to be a meaningful component in meeting the demands that our growing population is placing on food producers of the world. This method of farming has been increasing in popularity largely because of concern for our natural resources and the necessity to find safe and reliable food sources.

The leading method of raising plants indoors is hydroponic growing, a system where plants establish themselves in an inert growing medium and the roots suspend themselves in nutrient-rich water that recirculates again and again. This reuse leads to an estimated 90% water efficiency over field-based farming. In addition, indoor agriculture removes the need for the use of pesticides and herbicides because the environment is almost entirely isolated

from outside threats. Thus, the runoff that is often found in field-based farming no longer occurs, preventing pollutants from entering the environment. Finally, locally grown food avoids the need to move product miles from where is produced, vastly reducing the transportation carbon footprint.

Calculations show that 1-acre of indoor farming is equal to 10-acres of outdoor growing. This efficiency is the result of the incredible economy of space in plant layout and the ideal growing climate which allows plants to thrive in the indoor environment where external factors such as light and water are carefully controlled and monitored. Vertical farming systems essentially stacks greenhouse systems on top of one another and the output is multiplied.

The proposed vertical hydroponic farm will be a highly productive, environmentally-friendly source for local "365" fresh produce.

Our natural produce will be offered to local restaurants, community residents/volunteers and other charity organizations. We will be able to provide clean, natural food locally so that our community can be closer to where our food and health truly comes. Opportunities have also been identified to partner with HCPSS and other large county consumers, who see tremendous value in a local production partner. The organic waste associated with our growth can also be processed into a usable clean biofuel.

Vertical farm innovator Penny McBride of Vertical Harvest will work with our team to establish a successful vertical farm. We will also partner with Power52 and The Arc of Howard County to marry the Vertical Farm operation with workforce development programming. This will offer skills development along with internship and employment opportunities. It will also enable us to provide fresh natural food and well-paying jobs for community residents who work with and for LRVC's Vertical Farm.

# URBAN RENEWAL STRATEGIES FOR LONG-TERM REVITALIZATION

# INTEGRATION OF PLAN WITH SURROUNDING PROPERTIES

As previously discussed, sustainability is a key element in the redevelopment of the Long Reach Village Center. Our strategies include a mixed of uses, abundant public gathering spaces, creation of a transportation hub, careful integration of retail and commercial offerings to fit the needs of Long Reach and the greater Howard County community, preservation of current uses and a committed team of long-term owners and management.

But urban renewal is not done in a vacuum. A successful urban renewal effort must be woven into the fabric of the surrounding neighborhood. Our plan accomplishes this in the many ways discussed above and the interconnection and linkage discussed below, but also through careful attention to building height and massing, the welcoming transition from Tamar Drive with a gateway entrance feature, with the lush Village Green and plaza beyond and the many innovative elements that are not available anywhere in Howard County. Together, the Long Reach Village Center can be transformed from an underutilized eyesore to a desirable destination for shopping, public events, employment and residential.



**Future Development Potential** - The illustrative plan highlights a potential development framework for the southwestern portion of the Urban Renewal Area. The long-term development plan indicates the opportunity to expand the proposed street network and incorporate additional parks and open spaces to create a successful, neighborhood extension of the Long Reach Village Center Master Plan.

# THE DEVELOPMENT TEAM

# **OVERVIEW OF TEAM**

Orchard Development Corporation has assembled a team of design, development, financing, leasing and property management professionals with extensive experience in executing successful mixed-use real estate projects in Columbia, Howard County, and across the country. Every member of the team is based nearby in Maryland, and, many have deep roots in Howard County, including Orchard Development, Williamsburg Homes and energy expert Jason Jannati.

In addition, key team members have collaborated on other similar successful mixed-use projects. Most notably in Columbia, Orchard Development Corporation was a co-developer on the Metropolitan, the 380-unit mid-rise multifamily project with retail and a parking garage on the edge of Columbia Mall. Also involved in the project was Gutschick, Little & Weber, PA for civil engineering; Design Collective, Inc. for architecture, interior design and landscape design, and; Todd D Brown, Esq., a Partner with Shulman Rogers, on zoning, legislative, land use and plan approvals.

Ellicott City-based Orchard Development Corporation (ODC) has called Howard County home for nearly 40 years and will serve as the lead developer for the mixed-use redevelopment of the Long Reach Village Center. ODC has a long and successful history of residential, retail and commercial development in and around Howard County. ODC also has a proven track record of working with the County in partnership on a number of projects, including the Orchard Crossing Apartments; Patuxent Square, a mixed-use residential and retail project; and the New Cultural Center, a mixed-use performing and visual arts center with residential that is currently moving through the approval process and is slated for a construction start this Fall.

Other key members of our team include the design professionals at Design Collective, Inc. and Gutschick Little & Weber, PA. As noted, we have worked successfully with both firms on a number of projects, most recently the Metropolitan in Downtown Columbia and the New Cultural Center located in the Crescent Neighborhood. Both firms have extensive experience in Howard County as well as with similar mixed-use projects.

Adding to our depth and capabilities in the area of zoning, land use and the site plan approval process is arguably the most experienced attorney who works in this realm in Howard County, Todd D. Brown Esq. ODC has worked with Mr. Brown on the Metropolitan and New Cultural Center projects; additionally, Mr. Brown has done extensive work for the Howard Hughes Corporation, among other clients.

A project of this size and scope will rely on a large general contractor with a proven track record on large and sophisticated projects. We are privileged to have one of the preeminent general contractors in the country on our team, the Baltimore-based Whiting-Turner Contracting Company.

We take the business of energy conservation and alternative energy very seriously, and, for that reason, we have a full complement of experienced experts who are at the cutting edge of energy technology on the team. They include Jason Jannati, a Columbia-based alternative energy entrepreneur, Urban Ingenuity, an experienced energy system finance firm, and Bith Energy, Inc., a certified Minority Business Enterprise (MBE) as well as a Disadvantaged Business Enterprise (DBE) with a track record in alternative energy design and solutions.

In the area of expanded services for seniors and innovative project features, including a food incubator, workforce training, and responsible community farming, our team is rounded out with a broad range of highly visible and successful organizations including Howard Community College, The ARC of Howard County, Vantage House Senior Communities, Power52 and Vertical Harvest.

Our proposal includes not only a mix of uses, but a well thought out range of uses and strategies that are designed to meet the needs of the existing Long Reach Village residents, to attract new residents and business, to offer compelling reasons to be a destination for the larger Howard County Community, and to be able to sustain itself for the long haul. The ODC team has the experience and vison to make this happen.

# **ORGANIZATION CHART**

An organization chart displaying the roles and relationships between the principal team members follows. Below is the summary of the team:

Master Developer
Planning, Design & Architecture
Civil Engineering & Surveying
General Contractor
Retail/Comm.Leasing & Prop.Mgmt.
Energy Sustainability & Innovation

Townhome Builder
Senior Living Enhanced Services
Food Incubator & Workforce Training

Vertical Garden Lender Partner

Lender Bank Lender Bank Equity Financing Orchard Development Corporation Design Collective, Inc.
Gutschick Little & Weber
Whiting-Turner Contracting Co.
MacKenzie Companies
Jason Jannati, Urban Ingenuity &
BithEnergy, Inc.
Williamsburg Homes
Vantage House Senior Living Comm.

The Arc of Howard County
Howard Community College
Power52
Vertical Harvest

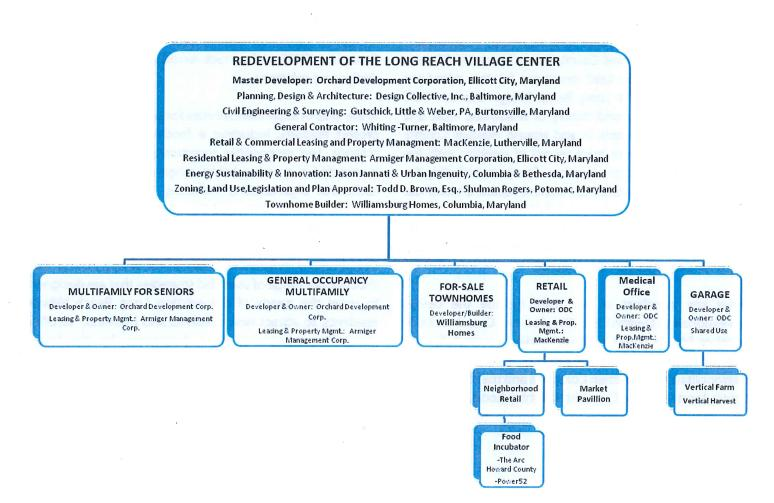
BB&T AGM Financial Services Greysteel

**Howard Bank** 

Cecily Bedwell, AICP Carl K. Gutschick, PE Jeff Cooper, VP John Harrington, Sr.VP Jason Jannati Robert Wallace, Sr. Bruce Harvey, Pres. Meriann P. Ritacco, Ex.Dir. Cindy Parr, Exec. Dir. Kathleen Hetherington, Ed.D. Ray Lewis Penny McBride, Founder Mary Ann Scully, Chairman, President, and CEO Spencer B. Perry, VP Brian LaChappele, Sen. VP Brendan Scanlon, Sen. Dir.

L. Earl Armiger, CEO

<sup>\*</sup> Detailed Firm qualification information and resumes can be found in Appendix IV.



# SUMMARY EXAMPLES OF SUCCESSFUL DEVELOPMENT

# OrchardDevelopment







# The Metropolitan Columbia, Maryland (co-developed with HHC & Kettler)

- » 380 Apartments
- » 14,000 sf Retail
- » Completion: September 2014
- » Completed Value: \$92,000,000
- » Fully Stabilized, Residential & Retail

# Patuxent Square N. Laurel, Maryland

- » 80 Apartments
- » 16,000 sf Retail
- » Completion: May 2007
- Completed Value: \$20,400,000
- » Fully Stabilized, Residential & Retail

### Selborne House of Dorsey Hall Columbia, Maryland

# » 120 Senior Apartments

- " 120 Schlot Aparenens
- » Completed Value: \$21,600,000
- » Fully Stabilized

# Orchard Crossing Apartments Columbia, Maryland

- » 187 Apartments
- » Completion: September 1992
- » Completed Value: \$26,500,00
- » Fully Stabilized

### DESIGNCOLLECTIVE









# Warfield Neighborhood Columbia, Maryland

- » Size: 45 Acres
- » Completion: 2013 (Architecture is currently under construction)
- » Project Cost: \$350,000
- » Services Rendered: Planning & Full Architecture Design

# Howard Community College Masterplan & Architecture Columbia, Maryland

- » Size: 120 Acres
- » Completion: 2006
- » Project Cost: \$185,000
- » Services Rendered: Planning & Full Architecture Design


# Columbia Town Center Charrette Columbia, Maryland

- » Size: 14,000 Acres
- » Completion: 2005
- » Project Cost: \$350,000
- Services Rendered: Planning

# Metropolitan Columbia, Maryland

- 380 Apartments
- » 13,700 sf Retail
- » Completion: 2015
- » Completed Value: \$58,600,000
- » Services Rendered: Full Architecture Design, Interior Design & Landscape Architecture

# TIMELINE



### PHASE 1

# **Step 1: Preliminary Community Meetings, Village Center Board**

- » Village Center Community Plan
- » Village Center Concept Planning Workshop

(3 Months to achieve approval)

# Step 2: Preliminary Development Plan (PDP)/Zoning Board Approval

- » Pre-Submission Meeting 1
- » Pre-Submission Meeting 2

(6 Months to achieve approval)

# PHASE 2

Step 3: Comprehensive Sketch Plan (CSP)/ Design Advisory Panel (to extent required)

- » Staff Review
- » Planning Board Hearing

(6 Months to achieve approval)

# Step 4: Final Development Plan (FDP)/ Design Advisory Panel (to extent required)

- » Staff Review
- » Planning Board Hearing

(6 Months to achieve approval)

# Step 5: Site Development Plan (SDP)/ Design Advisory Panel (to extent required)

- » Staff Review
- » Planning Board Hearing

(6 Months to achieve approval - Building Permit Review will be achieved during the SDP Process simultaneously)

# **CONCLUDING SUMMARY**

Orchard Development Corporation has laid out a plan for the Long Reach Village Center that addresses the redevelopment objectives outlined in the Reimagine Long Reach Village Center Proposed Plan, is consistent with the County's Urban Renewal Law and meets the criteria established in the RFP. More importantly, we view our plan as a starting point to engage the Long Reach Village community and the County in a series of meetings and charrettes designed to fine-tune and improve the overall plan, the buildout program, layout and plan features to best fit the needs of current residents and business. Specific objectives have been addressed as follows:

# **ECONOMIC SUSTAINABILITY**

A careful mix of convenience retail and services combined with innovative uses like a food & tech incubator, market pavilion and vertical farm will set the Long Reach Village Center apart from any of Columbia's Village Centers as well as other retail and commercial offerings in the Columbia area. Adding further stability to the new retail and commercial is a new multi-generational mix of residential, including for-sale townhomes as well multifamily rental options, all within the Center and pedestrian friendly. Finally, the proposed partnerships with Howard Community College, The ARC of Howard County, the Howard County Farm Bureau, Vertical Harvests and Power52 add stable institutional and entrepreneurial support and expertise that will enhance the stability and sustainability of the retail and commercial uses.

# CONNECTIVITY

The proposed plan provides well marked, easily identifiable pedestrian circulation in and around the Village Center, with connections to the high school and surrounding community. We also propose the Center to be a transportation hub, as shown on the concept plan, with a sheltered transit stop for buses and Uber/Lyft, bike rack and a shared bike station. These pedestrian and transportation links beyond Long Reach will help activate the Center and make it more accessible as a destination.

# **COMMUNITY SPACES**

A focal point of the proposed plan is a large welcoming green and plaza at the intersection of Tamar and Cloudleap, with an outdoor pavilion, seating, walkways and a wide-open green space. This area can serve as a venue for community festivals, entertainment, and all manner of gatherings. In addition, the Market Pavilion will open up to the plaza with a wide sidewalk, which will

be able to accommodate outdoor café tables for dining in good weather. Further, we understand the importance of the current community uses and we intend to retain an enhanced orientation to the Stonehouse, the CA Arts Center and the Interfaith Center. We will also re-locate the County Police sub-station within the new center. Especially, our proposed plan would open up access and visibility for the Stonehouse.

### **BUILDING & SITE DESIGN**


The award winning firm of Design Collective, Inc. has developed a concept plan that is rich in features and high quality finishes, including landscaping, and which integrates well with the existing neighborhood. The buildings will be LEED certified and the site will be developed utilizing best practices in all areas of storm water management and environmental controls. In addition, Williamsburg Homes will offer a high quality of design and finish in their for sale townhomes, adding attractiveness and value to Long Reach.

### INNOVATION

ODC's vision for the Long Reach Village Center redevelopment includes a number of innovative elements designed to enhance sustainability, attract a broader surrounding community, address energy efficiency and environmental issues, and create a fun place to live, work and shop. These features include state of the art alternative energy solutions, a food & tech incubator and vertical farm. It's not just innovation for innovation sake, these features will contribute to the synergy that will make the new Village Center a success.

# **LOCAL & EXPERIENCED TEAM**

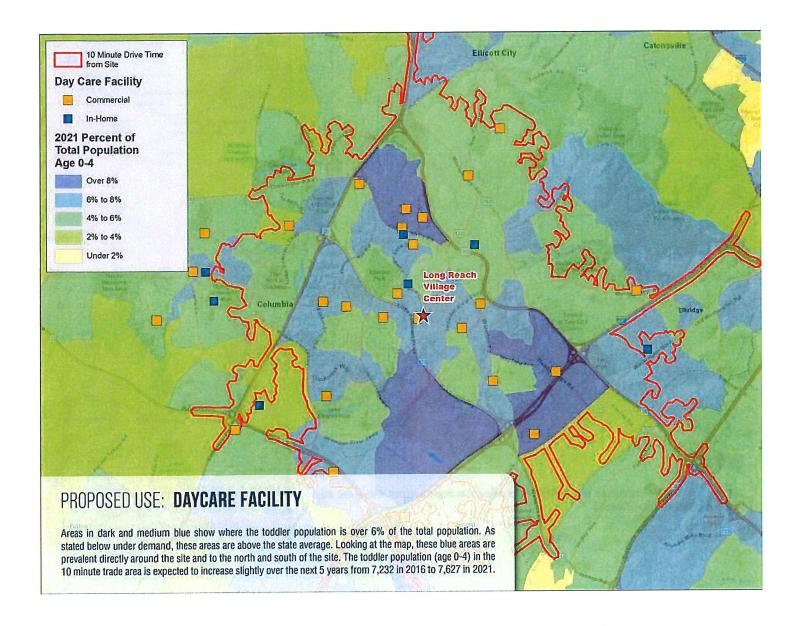
As discussed previously, ODC has assembled a local, broadbased and experienced team. We are committed to get this done right, and we are committed to be fully engaged for the long haul to insure the success and desirability of the Long Reach Village Center for years to come.



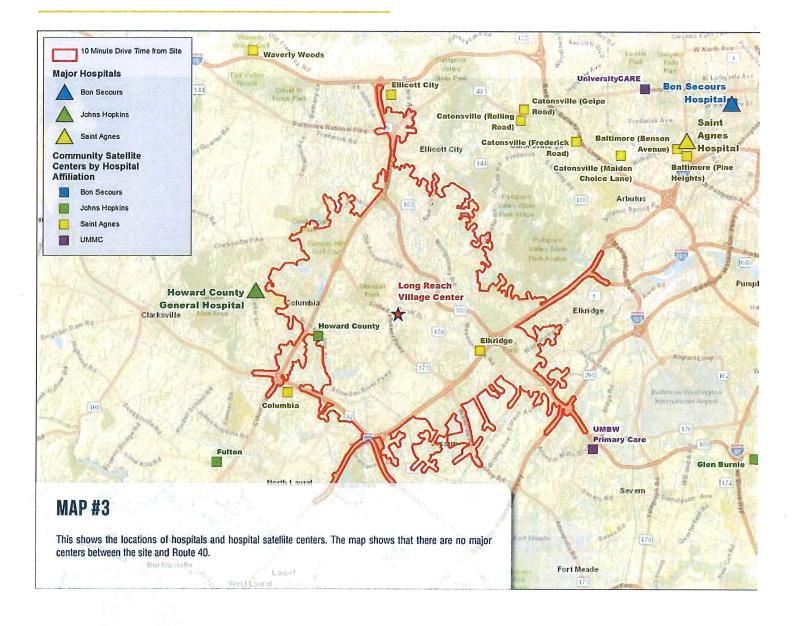
# **APPENDICES**

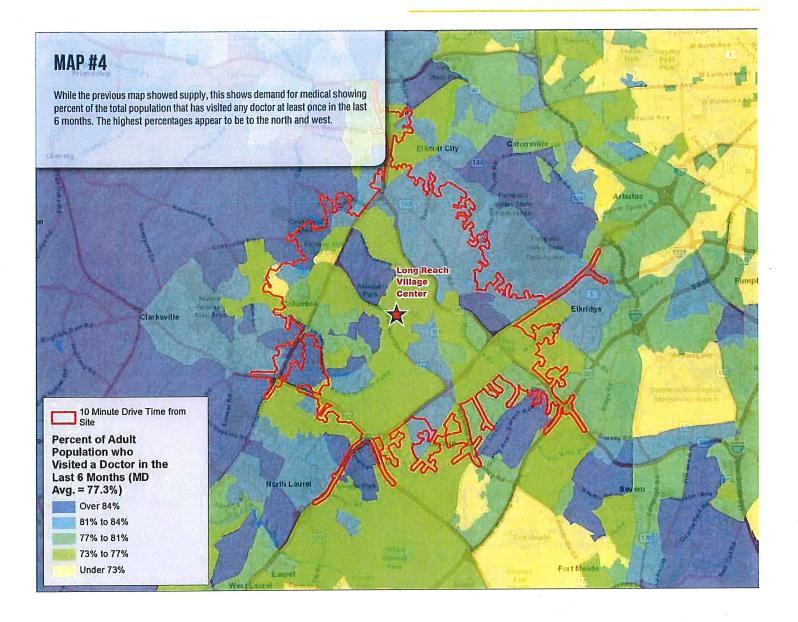
# APPENDIX I - COMMERCIAL REAL ESTATE MARKET MAPS



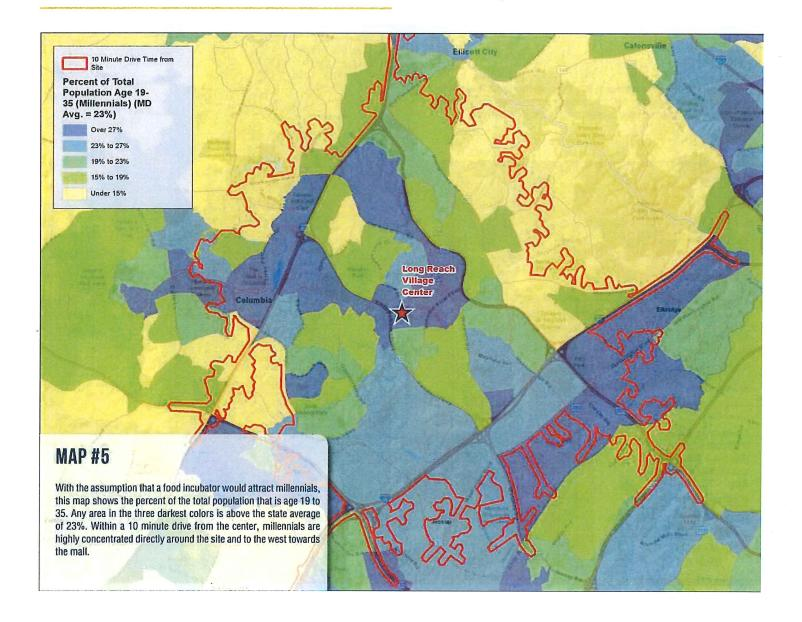


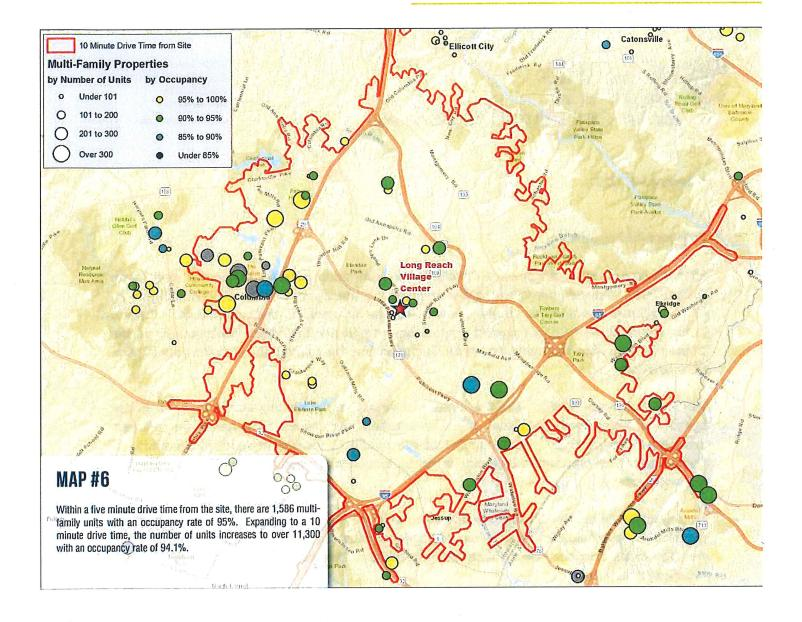
### **APPENDIX I**





### **APPENDIX I**





### APPENDIX II - LETTERS OF SUPPORT



10901 Little Patuxent Parkway Columbia, MD 21044-3197 443-518-1000 MID Relay 711 www.howardcc.edu

February 14, 2017

To Whom It May Concern,

After discussions with the Orchard Development team about their plans for the Long Reach Village Center redevelopment, my staff is confident that the proposed food and technology hub, which includes a workforce training center, will be an asset to the community. Howard Community College (HCC) is eager to explore opportunities with Orchard Development as the food and technology hub could be helpful in supporting the community with job training and skills development.

This new incubator facility, with the latest technology, programming and equipment in the agricultural and technology space, offers an excellent opportunity to enhance the college's existing culinary offerings. The planned incubator could be a resource to assist HCC in efforts to develop noncredit workforce development and continuing education courses in food service and renewable energy.

In conjunction with the Orchard Development and the Power52 team, the college sees an ' ' ' opportunity to provide enhanced learning opportunities for HCC students and training for members of the community workforce. Students could receive mentorship and opportunities for experiential learning.

Being able to work with Orchard Development and the Power52 team on workforce development will be highly effective as the recognition of HCC and the Power52 brand will help to continuously attract many community members looking to build skills and employment in the agricultural and technology sector.

It is with great pleasure that Howard Community College supports Orchard Development's innovative proposal for the Long Reach Village Center revitalization project.

Sincerely,

Kathlew Hetherington, Ed.D.

President

President





Achieve with us.

OFFICERS

Dorothy Plantz President

Howard Community College

William Erskine Vice-President Offit Kurman

Pam Guzzone Secretary

Community Advocate

Jane Padgett Treesurer M&T Bank

Ed Wilson President Emeritus Constellation

DIRECTORS
Elliot Arditti
Community Advocate
Jeffray Armiger
88&T

Alex Barnes People Power

Cathy M. Copa Centers for Medicare & Medicald Services

Joseph R. Geld PNC Wealth Management

Sarah Hochbaum Community Advocate

Phil Kiracofe Gooseworks Consulling

Mike Lewis Ourisman Hyundal and Chrysler Dodge, Jeep & Ram

Michael Muñoz Howard Bank

Catherine Ragglo Community Advocate

Doreen Shing Self-Advocate

Kathy Tellis Community Advocate

STAFF Cindy Part Executive Director

Susan M. Haynes Assoc, Executive Director of Administration

Deborah L. Wagner

Assoc. Executive Director of Services

THE ARC OF HOWARD COUNTY 11735 Homewood Road Ellicott City, MD 21042 T 410 730 0538 W www.sichoward.org February 1, 2017

County Executive Allan Kittleman Howard County Government 3430 Courthouse Dr. Ellicott City, MD 21043

**Dear County Executive Kittleman:** 

It is with excitement and pleasure I send this letter to ask for your support of Orchard Development's plan for the revitalization of the Long Reach Village Center. We, here at The Arc of Howard County, are thrilled about the possibility of partnering with the likes of Orchard Development, Penny McBride, founder of Verticals Harvests and Power52 and certainly Jason Jannati.

As you know, The Arc of Howard County is constantly seeking opportunities to develop partnerships that will enhance the lives of the people we support. We feel very fortunate to have this new prospect that will create employment and training for individuals with disabilities to engage in a vertical farm operation. As you know, it is critical for people with disabilities to be as integrated as possible in the community.

The vision that the Orchard Development team has for the revitalization of Long Reach will offer a diversity of experienced farmers working with entry level individuals in the community and people with disabilities to achieve a common goal. These partnerships will create meaningful employment that is sustainable and key to enhancing the health of the community at large. Not to mention it will offer a community gathering location with healthy food that can be offered locally and/or delivered 365 days a year.

We are hopeful that this project will move forward and we will all reap the benefits of a sustainable, resilient community model.

Sincerely,

Cindy Parr

# APPENDIX III - DETAILED TEAM CAPABILITIES, RESUMES, EXPERIENCE & ADDITIONAL EXAMPLES OF SUCCESSFUL DEVELOPMENTS



### **MASTER DEVELOPER**

### **OFFICE LOCATION**

5032 Dorsey Hall Drive Ellicott City, Maryland 21042 (P): 410.964.2334

### YEARS IN BUSINESS

38 Years

**SIZE OF STAFF** 45 People

### **SERVICES**

- Development
- Real Estate
- Property Management

WEBSITE

www.orcharddevelopment.com

Founded in 1979 by L. Earl Armiger, Howard County-based Orchard Development Corporation has developed more than \$1 Billion of residential and commercial real estate in Maryland, Virginia, Pennsylvania, Florida and Washington, DC. In Howard County alone, Orchard has developed 23 residential communities comprising more than 3,500 residential units as well as 150,000 square feet of commercial space. Orchard's capabilities in building and real estate development span the full range of land acquisition & development, project financing and building construction of residential, retail and office projects.

Beginning with it's first planned communities, the 118 unit Orchard Hill and the 575 unit Sewell's Orchard, the company has developed land for more than 5,500 residential units over the past thirty-five years. With its affiliate company, Armiger Management Corporation, the focus of the business in recent years has been the development and management of market rate, mixed-income & affordable apartments and senior communities. These projects have been financed through a variety of methods including banks, insurance companies, state and local housing finance agencies as well as FHA insured programs. Notable projects include the Orchard Club Apartments in Elkridge, and Orchard Crossing, Selborne House of Dorsey Hall, Hickory Crest and Orchard Meadows at North Ridge in the Columbia, Maryland area.

Non-residential developments include several projects completed by ODC and members of the ODC team. This includes over 100,000 square feet of office space, strip retail, mixed-use retail and pad site development.

The Company has also successfully partnered with others to jointly develop projects, most notably Chesapeake Realty Partners in the Orchard Meadows at North Ridge in Ellicott City, Maryland and the Howard Hughes Corporation & the Kettler Companies in the \$100M Metropolitan mixed-use project in Columbia, Maryland.

In recent years, Orchard has received national awards for its Selborne House communities from the National Association of Home Builders (twice) and the National Association of Housing and Redevelopment officials, as well as an achievement award from the Home Builders Association of Maryland for its active adult community, Hickory Crest. The company has also received awards for best Apartment Community, from the local builders association, and Outstanding Achievement Award for affordable housing from the State of Maryland.

The most recent award in 2012 was a Certificate of Merit in architectural design and construction for a 22 unit infill project in the historic district from the Borough of Gettysburg. Also, in 2010 Orchard Development Corporation received an Historic Preservation Award from Baltimore Heritage, Inc for the John Manley House. This project featured the adaptive re-use of a former school into affordable senior housing, successfully completed with co-developer Homes for America, Inc.



With its partner Chesapeake Realty Partners, Orchard Development's Orchard Meadows at North Ridge communityachieved the Silver Level of green certification from the National Association of Homebuilder's NGBS program. All new Orchard projects will be designed to similar green standards, utilizing best practices, techniques and materials for energy efficiency and environmental standards.

Orchard Development is committed to sustainable development and green building practices. Embracing the six tenants of the National Green Building Standard we will educate our team as we create apartment homes that use energy, water and materials efficiently and provide enhanced indoor air quality. As individuals, and as an organization, we are mindful of future generations by striving to minimize our impact on the environment. A green built apartment home is more comfortable, healthy and cost efficient for its residents.

Living a green lifestyle is more than a frame of mind; it's a commitment to making good choices. Literally every decision we make can be 'green' in one way or another: our food, consumables, household goods, transportation and now – even the apartment homes we rent.

To support this growing desire for a sustainable lifestyle, Orchard Development launched its Green Building Program in 2012 with a National Green Building Certified apartment development at Orchard Meadows at North Ridge, Ellicott City, Maryland. Orchard Development's "green" apartment homes provide the energy and environmentally conscious tenant with healthy, energy-efficient living that is affordable, low maintenance and offers the best in sustainable living.

Following strict National Green Building and ENERGY STAR® standards, Orchard Development's green-built apartment homes are among the first National Green Building Certified available to consumers in Howard County.

For communities in Virginia, Orchard Development is designing to the EarthCraft Multifamily Virginia, which is the country's first multifamily-specific green building program. It addresses both newly constructed multifamily projects and renovations. The result is Multifamily communities that are healthy, operationally cost effective, as well as energy, water and resource efficient. In addition, each EarthCraft Multifamily unit has its own dedicated fresh-air intake for optimum indoor air quality.

COMMUNITY NAME	LOCATION	NO. UNITS	PROGRAM TYPE
Orchard Club Apartments	Elkridge, Maryland	196	Market/ LIHTC
Orchard Crossing Apartments	Columbia, Maryland	187	Market/ LIHTC
Orchard Crossing Townhomes	Columbia, Maryland	36	Affordable
Selborne House of Laurel	Laurel, Maryland	126	Senior/ LIHTC/FHA
Selborne of Dorsey Hall	Ellicott City, Maryland	120	Senior/ LIHTC
Patuxent Square	Laurel, Maryland	. 80	LIHTC
Orchard Mills Apartments	Dale City, Virginia	280	LIHTC
Maple Avenue Apartments	Purcellville, Virginia	60	LIHTC
Longfellow Arms	Washington, DC	30	LIHTC
Orchard Landing Apartments	Dumfries, Virginia	184	LIHTC
The Carlisle Apartments	Gettysburg, Pennsylvania	22	Market/ FHA
John Manley House	Baltimore, Maryland	30	Seniors/ LIHTC
Orchard Meadows	Ellicott City, Maryland	240	Market
The Metropolitan	Columbia, Maryland	380	Market
TOTAL		1,971	evill schingunds, vitrum

COMMUNITIES IN DEVELOPMENT					
COMMUNITY NAME	LOCATION	NO. UNITS	PROGRAM TYPE		
Artists Flats/New Cultural Center	Columbia, Maryland	200	Mixed-Income		
Orchard Ridge	Fredericksburg, Virginia	169	LIHTC		
Orchard Overlook	Frederick, Maryland	207	Market/ LIHTC		
Orchard Village Center	Kent Island, Maryland	331	Market		
TOTAL	Andoels, and	907	ns sesioni beansilns stilven		



# Orchard Crossing Columbia, Maryland

- » 187 Units
- » Garden Apartments
- » Delivered 1995



### Orchard Club Apartments Elkridge, Maryland

- » 196 Units
- » Garden Apartments
- » Delivered 1992



### Orchard Meadows at North Ridge Ellicott City, Maryland

- » 240 Units
- » Luxury Apartments
- » Delivered 2012



### Selborne House of Dorsey Hall Ellicott City, Maryland

- » 120 Units
- » Affordable Senior Apartments
- » Delivered 2003



### Hickory Crest Columbia, Maryland

- » 88 Units
- » First Active Adult Community in Howard County
- » Delivered 2005




# Patuxent Square N. Laurel, Maryland

- 80 Units
- » Apartments/Retail/Commercial
- » First Mixed-Use Project Under Route 1 Revitalization Plan

### L. EARL ARMIGER

### CHAIRMAN & CEO | ORCHARD DEVELOPMENT CORPORATION



**EDUCATION**University of North Carolina

YEARS WITH FIRM

TOTAL YEARS EXPERIENCE

### **PROFESSIONAL AFFILIATIONS**

 Home Builders Association of Maryland Since founding Orchard Development Corporation in 1979, L. Earl Armiger has been the managing general partner in the development of more than \$1 Billion of residential and commercial real estate. Orchard Development and its affiliate company, Armiger Management Corporation, develop, lease, and manage an award-winning portfolio of multi-family communities throughout the Mid Atlantic region. Mr. Armiger's companies have focused on market-rate rentals as well as mixed income housing, of which more than 1,200 apartments have been financed with Low Income Housing Tax Credits. In recent years his companies have successfully completed a wide variety of projects including seniors housing, adaptive re-use, and mixed-use infill projects. Commercial project experience includes both office and retail projects.

Mr. Armiger's commitment to housing is exemplified by his national and local recognition and service. In 1991, Mr. Armiger was awarded the coveted Builder of the Year designation by the Home Builders Association of Maryland. In 2000-2001 Mr. Armiger was the National Association of Home Builders (NAHB) Vice President for the Mid-Atlantic region. Mr. Armiger has served the national builder's association as Chairman of the Seniors Housing Council, Chairman of the Housing Credit Group, Chair of the Multi-Family Council as well as Chairman of NAHB's standing committee on Housing Finance. In this capacity, he participated in the Mortgage Roundtable and meetings with high level government officials on the delivery of financing to the home building industry. Mr. Armiger is a Senior Life Director NAHB's Board of Directors.

In 2007, Mr. Armiger was named Business Person of the Year by the Howard County Chamber of Commerce.

With a Master of Regional Planning degree from the University of North Carolina, Mr. Armiger has lectured in land development at the university level and has presented programs on senior housing, affordable housing, infill development and Smart Growth for numerous organizations. Mr. Armiger currently serves on the Advisory Board of the Master of Real Estate Development program at the University of Maryland, where he is a regular lecturer.

In recent years, Orchard Development has received national awards for its communities from the National Association of Home Builders, the National Association of Housing and Redevelopment officials and local awards from the Home Builders Association of Maryland. The company has also received awards for best apartment community, and Outstanding Achievement Award for affordable housing from the State of Maryland.

In 2007, the National Housing Endowment awarded Mr. Armiger and Orchard Development the Gold Builder Achievement Award for Outstanding Community Service. Orchard donated the \$10,000 first prize to the Columbia Foundation. Most recently, Mr. Armiger was given the Lifetime Achievement Award by the Homebuilders Association of Maryland.

# L. SCOTT ARMIGER PRESIDENT | ORCHARD DEVELOPMENT CORPORATION



**EDUCATION**University of Maryland,

The Johns Hopkins University

YEARS WITH FIRM

TOTAL YEARS EXPERIENCE

### **PROFESSIONAL AFFILIATIONS**

- Home Builders Association of Maryland
- Licensed Realtor

Scott Armiger has over 30 years experience in real estate construction, design and development as well as sales and marketing 2004 and has been instrumental in the development of over \$300 Million in real estate development in Maryland, Virginia and Pennsylvania. Over this period he has been responsible for acquisition, feasibility, government approvals, construction and financing for each project. His expertise in construction and development has earned numerous awards for the company. Prior to joining Orchard Development, Scott worked as a project engineer for a general contractor as well as a new homes salesperson.

He is a past president of the Home Builders Association of Maryland (2013) and currently serves on the Board of Directors. While serving on the Board he was able to grow the association and facilitated the merger of the two largest building industry associations' in Maryland. Scott has been named a Life Director for the new entity, the Maryland Building Industry Association. He also serves on the Home Builders Care Foundation Board, which provides quality shelter throughout Maryland for those in need.

Scott holds a Bachelor of Science in Business Management from the University of Maryland as well as a Master of Science in Real Estate Development from The Johns Hopkins University. While attending graduate school at JHU, Scott won the Paul Lee Cordish Scholarship for academic excellence. He is also a licensed Realtor in Maryland.

THE COMPANY OF THE LONG DEACHABLE ACE CENTED. TECHNICAL DRODOCAL DADTA

### **ROBERT W. DESANTIS**

### SENIOR VICE PRESIDENT & COO | ORCHARD DEVELOPMENT CORPORATION



**EDUCATION**University of Maryland

YEARS WITH FIRM

TOTAL YEARS EXPERIENCE

### **PROFESSIONAL AFFILIATIONS**

Licensed Realtor

Bob's diverse background includes over 35 years experience in land acquisition and development for single-family, townhouse and multi-family residential as well as retail and office projects. He also has hands-on experience in multi-family rehabs, new construction, adaptive re-use as well as leasing and property management.

As a general partner on several projects he has had bottom-line responsibility for negotiating construction and permanent loans with various lenders including banks, insurance companies and government agencies. Bob has also participated in successfully placing debt and raising private and public equity for real estate projects valued at over \$250 million. This includes the Saratoga Court Apartments, a unique \$14 million adaptive re-use of an abandoned warehouse/office building in downtown Baltimore. The building was successfully renovated to house 77 loft-style rental apartments with garage parking, using an FHA-insured construction/permanent loan.

In addition, Bobhas held senior management positions with Grady Management and Whetstone Development Partners, and he was on the consulting staff of Coopers & Lybrand's National Housing Group in Washington, DC.

His experience also includes consulting clients in both the both public and private sectors such as the U.S Department of Housing & Urban Development, Maryland National Mortgage Corporation, The Alexandria Housing Authority, Montgomery Housing Partnership and the Housing Opportunities Commission of Montgomery County. These engagements and others have included construction management services, organization studies, feasibility analysis, market evaluations, loan underwriting and operations improvement studies.

Bob holds an undergraduate degree in Public Administration from the University of Maryland and post graduate studies in the MPA program there as well.

He is a licensed Realtor in the state of Maryland, and is active in a variety of charitable and civic activities, primarily through the Lido Civic Club of Washington D.C., having served two terms as President and as a 20 year member of its Executive Committee.

### **ROBERT T. WILLIAMS**

### VICE PRESIDENT & CFO | ORCHARD DEVELOPMENT CORPORATION



**EDUCATION**Towson University

Loyola College

YEARS WITH FIRM

**TOTAL YEARS EXPERIENCE** 

30


Bob's tenure with Orchard Development Corporation as Controller and now Treasurer has spanned twenty years. His responsibilities include every aspect of accounting needs for both Orchard Development Corporation and Armiger Management Corporation. His involvement includes pre-development, obtaining financing, construction period and post management of real estate projects in the portfolio.

Before Orchard Development, Bob held real estate development and property management controller positions with Land Design and Development and First American Management. His experience with Real Estate started with the public accounting firm, Coyne & McClean, Chartered in Towson, Maryland where he provided management advisory services to the entire client base. His specialty in accounting software and computerized accounting systems allowed him to teach in the Loyola College Professional Development Program and the Maryland Association of CPA's as a lecturer.

Bob holds and undergraduate degree in Business Administration-Accounting from Towson University and post graduate studies in the MBA program at Loyola College. When not in the office, he enjoys coaching lacrosse for the last 35 years on the high school and recreation/club levels.

### D E S I G N C O L L E C T I V E

### **ARCHITECTS & PLANNERS**



### OFFICE LOCATION

601 East Pratt Street, Suite 300 Baltimore, Maryland 21202 (P): 410.685.6655

### WEBSITE

www.designcollective.com

### YEARS IN BUSINESS

38 Years

### SIZE OF STAFF

93 People

### SERVICES

- Architecture
- · Urban Design & Planning
- Landscape Architecture
- Interiors
- · Environmental Signage & Graphics

### CORE COMPETENCIES

- Mixed-Use Multi-Family
- Urban Design & Infill Development
- · Commercial Office Buildings
- Workplace Environments
- Student Housing
- Student Life Facilities Dining & Recreation
- Life Sciences & Research Facilities
- Higher Education Facilities

Founded in 1978, Design Collective has grown from a sole practitioner to a national practice with over 90 employees in Baltimore, Maryland. Design Collective is a multidisciplinary design firm offering expertise, leadership and design innovation in the disciplines of sustainable planning, architecture, interiors, landscape architecture, environmental signage and graphic design to ensure comprehensive design solutions.

The firm has established an excellent reputation for providing quality, technically sound, cost sensitive and sustainable design solutions for both private and institutional clients. Our work is often highlighted in national journals and professional trade publications, repeatedly recognized for design excellence. The firm was ranked among the Top 100 architecture firms in the United States by Architect Magazine. Our more than 300 awards for design excellence are a testament to the quality of our design and planning philosophy.

# MATT HERBERT, AIA LEED AP

### PRINCIPAL-IN-CHARGE - ARCHITECTURE | DESIGN COLLECTIVE, INC.



Matt, a Principal with over 17 years of experience, is one of Design Collective's most accomplished technical project managers. He has managed many of the firm's largest and most complex mixed-use, new construction and renovation in-place projects. Matt's extraordinary organization skills and a keen understanding of diverse design and engineering disciplines enables him to effectively coordinate large complex teams including consultants and contractors, where a collaborative approach is key to successful project delivery. Matt has served as project manager for more than \$400 million of built mixed-use projects for developer, university and institutional clients.

He serves as a trusted Design Collective studio leader, managing projects requiring large teams while serving as a technical, BIM, and construction systems resource within his studio. He is exceptionally experienced in a variety of delivery methods, including design-build, CM-at-Risk, and design-bid-build.

### **EDUCATION**

University of Maryland College Park, Master of Architecture, 2000

University of Maryland, Historic Preservation Certificate, 2000

University of Maryland College Park, Bachelor of Science in Architecture, 1998

### YEARS WITH FIRM

15

### **TOTAL YEARS EXPERIENCE**

17

### REGISTRATION

Registered Architect: MD LEED Accredited Professional

### **PROFESSIONAL AFFILIATIONS**

- · U.S. Green Building Council
- American Institute for Architects

### **SELECT PROJECTS & RELEVANT EXPERIENCE**

### CRESCENT OFFICE BUILDING A

Columbia, MD

### STADIUM SQUARE

Baltimore, MD

### **40 WIGHT AVENUE**

Hunt Valley, MD

### THE KINGSTON

Tysons, VA

### **HAMMERJACKS**

Baltimore, MD

### MERKLE CORPORATE HEADQUARTERS

Columbia, MD

### ADMINISTRATION BUILDING, UNIVERSITY

**OF MARYLAND** 

Baltimore, MD

### MAPLE LAWN OFFICE BUILDING 7

Fulton, MD

### WEBER PROPERTY

Reisterstown, MD

### **EASTPORT MIXED-USE DEVELOPMENT**

Eastport, MD

### ORTHOPAEDIC ASSOCIATES

Catonsville, MD

### BALLPARK VILLAGE

St. Louis, MO

ZURICH/KESWICK CAMPUS, JOHNS HOPKINS UNIVERSITY Baltimore, MD

VISUAL ARTS AND PERFORMING BUILDING, HOWARD COMMUNITY

COLLEGE Columbia, MD

### MAPLE LAWN COMMUNITY CENTER

Maple Lawn, MD

### MAIN CAFE RENOVATION, NATIONAL

AQUARIUM IN BALTIMORE

Baltimore, MD

# LIBRARY AND DINING HALL RENOVATION, COMMUNITY COLLEGE OF BALTIMORE

COMMUNITY COLLEGE OF BALTIMORE COUNTY

Dundalk, MD

# **CECILY BEDWELL, AICP, LEED AP BD+C**

### PRINCIPAL - PLANNER AND URBAN DESIGNER | DESIGN COLLECTIVE, INC.



Cecily is the firm's Planning and Urban Design Studio Leader with a specialty in neighborhood revitalization and public engagement. She manages all of the firm's complex planning projects involving market, economic, traffic, transportation, and environmental consultants. A tremendously skilled writer, she has prepared final reports and design guidelines for nearly all of Design Collective's master plan projects. Cecily is exceptionally skilled at facilitating public engagement processes, inspiring charrette and workshop participants, and building consensus from large, diverse stakeholder groups. Over her 20+ years as a professional planner, she has successfully guided numerous public processes by engaging stakeholders in meaningful dialogue, balancing competing interests, and developing contextually-appropriate, supportable master plans. Cecily has extensive experience presenting master plans, plan reports, and recommendations at public hearings, to Planning Boards, and to City/County Councils.

### **EDUCATION**

University of Maryland, Master of Architecture, 1996

Syracuse University, Bachelor of Arts, Architectural History, 1992

### YEARS WITH FIRM

19 Years

### **TOTAL YEARS EXPERIENCE**

21 Years

### REGISTRATION

Certified Planner LEED Accredited Professional

### **PROFESSIONAL AFFILIATIONS**

- USGBC
- AICP
- Congress of New Urbanism

### **SELECT PROJECTS & RELEVANT EXPERIENCE**

DOWNTOWN COLUMBIA MASTER PLAN Columbia, MD

CRESCENT NEIGHBORHOOD DESIGN GUIDELINES & FDP Columbia, MD

RENAISSANCE SQUARE CHARRETTE & MASTER PLAN
Columbia, MD

WARFIELD NEIGHBORHOOD DESIGN GUIDELINES & FDP Columbia, MD

**CENTRAL WEST BALTIMORE** *Baltimore City , MD* 

DOWNTOWN FREDERICK REVITALIZATION PLAN
Frederick. MD

BROADCREEK Norfolk, VA

CASCADE VILLAGE Akron, OH

LARGO SECTOR PLAN & SMA Prince George's County, MD

ELKTON CHARRETTE AND MASTER PLAN Elkton, MD

STATE CENTER TOD MASTER PLAN Baltimore, MD

GLEN LENNOX MASTER PLAN Chapel Hill, NC

RESIDENCE AT SOUTHPARK Charlottle, NC

ALSTON-CARY NORTHWEST AREA PLAN Cary, NC

ABINGTON MASTER PLAN Abington, PA

PORT ROYAL REDEVELOPMENT CHARRETTE & MASTER PLAN Port Royal, SC

GREATER UPPER MALBORO MASTER PLAN Upper Marlboro, MD

## **BRIAN REETZ, PLA, ASLA**

### LANDSCAPE ARCHITECT | DESIGN COLLECTIVE, INC.



Brian Reetz serves as Director of the Landscape Architecture Studio at Design Collective. Brian's expertise focuses on the revitalization and creation of complex urban open spaces both locally and nationally. Under Brian's direction each project is thoroughly analyzed, processed and developed with the intent to create meaningful open space that serves to enrich the local community. By combining thoughtful and creative design with a strong technical understanding of the built environment, Brian is able to balance grand vision with sound technical solutions allowing for buildable and achievable ideas.

### **EDUCATION**

University of Wisconsin-Madison, Bachelor of Science Landscape Architecture, 2000

YEARS WITH FIRM

TOTAL YEARS EXPERIENCE

### REGISTRATION

Professional Landscape Architect: MD

### **PROFESSIONAL AFFILIATIONS**

 American Society of Landscape Architects

### **SELECT PROJECTS & RELEVANT EXPERIENCE**

CRESCENT OFFICE BUILDING A Columbia, MD

PARCEL C1 & C2 Columbia, MD

THE METROPOLITAN Columbia, MD

THE METROPOLITAN PROMENADE Columbia, MD

6708 ALEXANDER BELL DRIVE Columbia, MD

**40 WIGHT AVENUE** Hunt Valley, MD

STADIUM SQUARE Baltimore, MD

INMARTECHNOLOGIES
Winston-Salem, NC

**ORTHOPAEDIC ASSOCIATES** *Catonsville, MD* 

PERSEI AT PIKE & ROSE Rockville, MD

PALLAS AT PIKE & ROSE Rockville, MD

METRO PIKE CENTER Rockville, MD THE ROTUNDA

Baltimore, MD

HANOVER CROSS STREET
Baltimore, MD

CRESCENT FALLS CHURCH Falls Church, VA

SOLAIRE AT 7100 WISCONSIN AVENUE Bethesda, MD

EASTSIDE BOND Pittsburgh, PA

EASTON TOWN CENTER PLAZAS Columbus, OH

CHARLES VILLAGE MAIN STREET Baltimore, MD

DOMINO SUGAR OPEN SPACE MASTER PLAN & FEASIBILITY STUDY Baltimore, MD

NEW HOUSING VILLAGE, UNIVERSITY OF SOUTH FLORIDA Tampa, FL

LIVING & LEARNING COMMUNITY, RUTGERS UNIVERSITY

Piscataway, NJ

# GLW Gutschick, Little & Weber, P.A. CIVIL ENGINEER

### **OFFICE LOCATION**

3909 National Drive Suite250 Burtonsville, Maryland 20866

### WEBSITE

www.glwpa.com

### YEARS IN BUSINESS

31 years

### SIZE OF STAFF

56 People

### SERVICES

- Civil Engineering
- Survey
- Land planning
- Landscape Architecture

### PROJECT PORTFOLIO

- · Enclave at Ellicott Hills
- Wincopia Farms
- Enclave at Ellicott Mills
- Stone Lake
- Gateway Residential

GLW was founded in 1986, to provide land development design services for residential, commercial and institutional projects in the Baltimore-Washington metropolitan area. It specializes in the Maryland counties of Howard, Montgomery and Prince George's.

GLW's services include civil engineering, land planning, landscape architecture and land surveying. GLW is able to take a project from the earliest concept/feasibility stages to permit acquisition. For the specialty disciplines such as geotechnical engineering, traffic, and wetland delineation, GLW has many fine working relationships with the consultants who provide those services. During construction, GLW provides survey layout, as-built, and construction observation services.

GLW's staff of 56 is comprised of civil engineers, land surveyors, land planners and landscape architects, along with designers, CADD personnel, and administrators. The high number of registered professionals assures that well-qualified individuals will be assigned to each project. From the beginning, GLW has believed that the best marketing is to perform well and help its clients accomplish their goals. GLW has proven over the years that it is able to consistently perform at a high level.

Over our 30-year existence, GLW has focused on Howard, Montgomery & Prince George's Counties. In most cases, GLW performed all the site design and survey work, with other consultants providing services for traffic, geotechnical, noise and environmental. In Howard, we have had hundreds of projects of which a sampling is listed above and in the resume provided.

## **CARL K. GUTSCHICK, P.E.**

### PRESIDENT | GUTSCHICK, LITTLE AND WEBER



### **EDUCATION**

University of Maryland B.S. 1975 Civil Engineering

University of Minnesota M.S. 1977Civil Engineering

### YEARS WITH FIRM

31

### TOTAL YEARS EXPERIENCE

40

### REGISTRATION

Registered Maryland Professional Engineer (1982)

### **PROFESSIONAL AFFILIATIONS**

- Suburban Maryland Engineering Society -Past President
- Home Builders Association of Maryland - Howard Chapter Board Member/Chair of Public Works Committee

Carl Gutschick has served as Principal-in-Charge on a wide variety of projects in Howard County since the firm's founding. He is recognized for his in-depth knowledge of the processes, regulations and the regulators in Howard County. There is a dedicated portion of the staff that regularly works on Howard County projects, furthering GLW's expertise in that jurisdiction.

### SELECT PROJECTS & RELEVANT EXPERIENCE

Over our 30-year existence, GLW has focused on Howard, Montgomery & Prince George's Counties. In most cases, GLW performed all the site design and survey work, with other consultants providing services for traffic, geotechnical, noise and environmental. In Howard, we have had hundreds of projects of which a sampling is listed below:

### **RESIDENTIAL (SINGLE FAMILY HOMES)**

- » Hunters Creek Farm
- » Westmount (Doughoregan Manor)
- » Governors Run
- » Walnut Grove

### **RESIDENTIAL (TOWNHOMES)**

- » Dorsey Hall
- » Columbia Village of Long Reach
- » Riverwalk
- » Brightfield
- » Willowwood

### **RESIDENTIAL (MULTIFAMILY)**

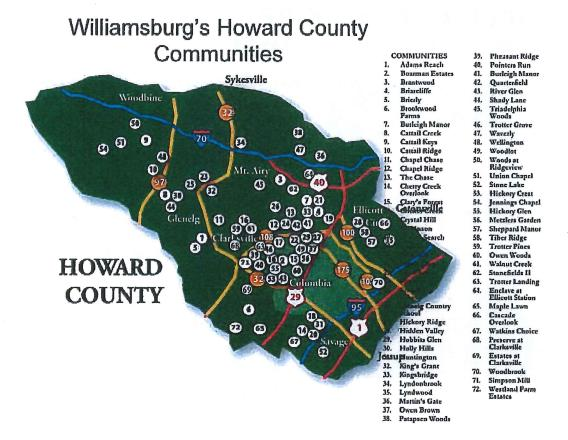
- » The Metropolitan
- » Monarch Mills
- » Lyndwood
- » Archstone in Columbia
- » Wyndham
- » Orchard Crossing
- » Parkview at Ellicott City
- » Evergreen at Columbia Mall

### **RESIDENTIAL (MIXED)**

- » Enclave at Ellicott Hills
- » Wincopia Farms
- » Enclave at Ellicott Mills
- » Stone Lake
- » Gateway Residential



### HOME BUILDER



headquartered in Columbia, Maryland. We were ranked as the 10th ranked builder in the Baltimore metropolitan area by Hanley Wood in 2014; only one other private company was in the top ten. Williamsburg was started in 1983 and has operated successfully for over 30 years. We are known for our wide range of product offerings from modest townhomes to executive townhomes, active adult townhomes and single family homes, and all ranges of detached single family homes. Our products have been recognized by the Maryland Building Industry Association (MBIA) for 33 straight years for excellence in design, livability and workmanship. The Company was started by Chip Lundy in 1983 and was recently turned over to Bruce Harvey, President and Tim Morris, Executive Vice President based upon a 6 year transition plan. Both individuals have been with the Company over 20 years and each has 30 years' experience in the homebuilding business. Our good reputation in the community is demonstrated by our customer survey responses. Over 97% of our customers

indicate that they would recommend us to their friends. This

is extraordinary in today's tough retail environment.

Williamsburg Homes is a privately owned builder

The Company began as one of the select builders in the new town of Columbia working closely with Columbia's developer, The Rouse Company. Williamsburg has built over 500 homes in the Columbia area. While many of those original builders have closed their doors, Williamsburg has remained viable by branching out to other surrounding neighborhoods and Counties as Columbia became built out. We now operate in 5 different Counties (Howard, Anne Arundel, Montgomery, Carroll, and Baltimore) and have grown to in excess of \$40,000,000 in revenues a year. Financially, the Company boasts a strong balance sheet and has over \$40,000,000 in committed bank financing. The company's bank financial partners are BB&T,Sandy Spring Bank,Howard Bank,Severn Savings Bank,and the Columbia Bank.

In addition to being a strong regional builder, the company has a long history of community involvement above and beyond its building activities. We serve on the Board of our trade association, Maryland Building Industry Association. We served on several of County Executive Kittleman's transition teams and have also served on the County's independent Spending Affordability Committee and the recently completed APFO review task force. Lastly, we have served on numerous nonprofit boards in the Howard County community, currently serving as Chair of the Board of Trustees of the Community Foundation of Howard County as well as serving on the Board of the Howard Hospital Foundation.









### **BRUCE HARVEY**

### PRESIDENT | WILLIAMSBURG HOMES

Bruce rejoined Williamsburg In 2007 and became President of the Williamsburg Group In January 2008. He has over 33 years of experience In the homebuilding Industry. Most recently, he was Division President for Lennar's Maryland Division. Prior to that, he was Chief Financial Officer for Patriot Homes, starting with Patriot In 1992 and helping to engineer the sale of Patriot Homes to Lennar In 2002. Prior to Patriot, Bruce was In key financial roles with The Ryland Group and NV Homes. He started his professional career with Peat, Marwick, Mitchell& Co. and has a Bachelors' Degree in accounting from the University of Maryland.

### **TIM MORRIS**

### **EXECUTIVE VICE PRESIDENT WILLIAMS BURG HOMES**

Tim has been with Williamsburg Homes since 1989 beginning as Its lead Sales Manager. He became Vice President of Sales In 1997 and has served In that capacity for 20 years now overseeing nearly 1000 new home sales In that time period. He has over 27 years of experience In the home building industry and previously worked for NV Homes as a Sales Manager. Tim holds a B.A. Degree In Business Administration and a B.S. Degree In Petroleum Land Management from the Louisiana State University.

### **CRAIG WYATT**

### VICE PRESIDENT/CONTROLLER WILLIAMSBURG HOMES


Craig has been with Williamsburg Homes since 2007. He has over 15 years of experience In the homebuilding Industry. Prior to Williamsburg, he spent 6 years as a Financial Coordinator for William Douglas Homes. Craig became the controller of Williamsburg In 2010. Craig holds a B.S. in Accounting from York College of Pennsylvania and is currently working on his MBA from Towson University.

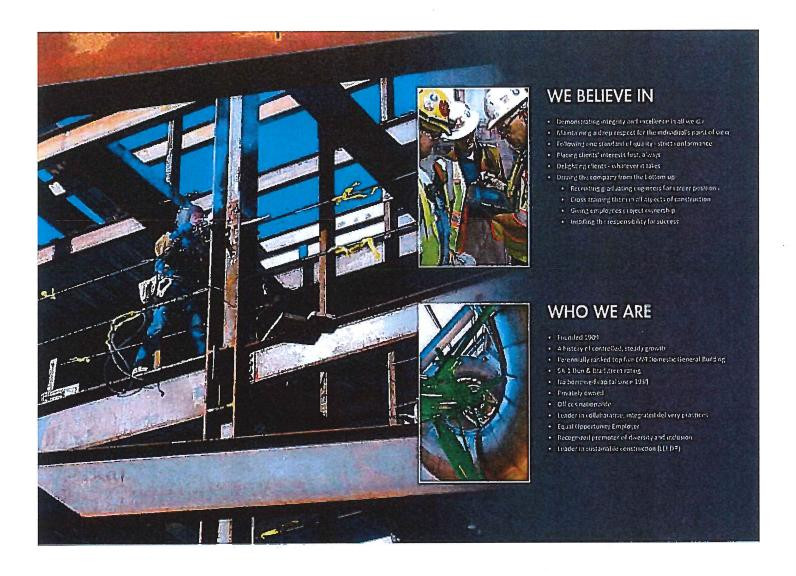
### **BILL MCBRIDE**

### PRODUCTION MANAGER | WILLIAMSBURG HOMES

Joining Williamsburg in 1996 as a construction supervisor, Bill has overseen the Company's construction activities for the last 11 years. Previously,he was Senior Project Manager for Ryan Homes. He has been building homes for Pulle, NV Homes, Ryland Homes, Ryan Homes, Craftmark Homes and Williamsburg since 1982. Bill's Construction experience has spanned a breadth of product types from multi-family homes with structured garage parking to multi-million dollar custom homes. He has been Involved In the construction of over 1,700 residential homes in his professional career.


# **CONTRACTOR**






# WHIING-TURNER

RETAIL

















There is a key reason why Whiting-Turner is a perennial leader in retail—we recognize the goal, and we commit to the necessary principles:

Nike

- Grand Openings are cast in stone
- Tenants drive the schedule
- The budget is the budget
- . It is all about the customer
  - Safe and secure
  - Comfortable
  - Free to shop
- Anchor/tenant contractor activities must be coordinated
- Completed floors and finishes must be protected
- Sustainability/LEED® initiatives must be promoted


We understand that different projects require specific approaches. Our experience spans the breadth of retail construction and renovation:

- Regional centers
- Center overbuilds
- Open air centers
  - Mixed-use
  - Lifestyle
- Power centers
- Community centers
- "Big box" retailers
- Anchor stores
- Tenant interiors
- Grocery Stores
- Movie Theaters & Restaurants
- Outlets

# SENIOR LIVING

**Enhancing Lifestyles** 

# WHITING-TURNER

















### **Understanding**

Whiting-Turner supports the mission to accommodate the wide range of cognitive and physical senior abilities. Our goal is to construct quality facilities (e.g., CCRCs, assisted living, long-term care, memory support, wellness/dining, independent living) that promote family and community involvement and interaction, as well as maximize the safety, quality of life, independence, autonomy, dignity, choice and privacy of the residents.

### Knowledge

Seniors expect and deserve facilities that respond to their individual needs. We understand the need for facility flexibility, and we have the skill to manage the construction of resident options. Whether you are financing your facility through tax credits, HUD, tax-exempt bonds or conventional methods, Whiting-Turner has the experience to meet the specified requirements.

### Sensitivity

If you are expanding and/or renovating an existing facility, our rigid and proven construction protocol promotes the safety, security, and continued comfort of your residents. Our many LEED\* Accredited Professionals are also attuned to any sustainability initiatives you may establish.

# THEODORE F. BORDER, III

# VICE PRESIDENT OF PROJECTS

### **KEY QUALIFICATIONS**

- Entered industry in 1986.
- Joined Whiting-Turner in 1992.

### **PROJECT HISTORY**

### **Federal Realty Investment Trust**

Mid-Pike Plaza Block 10: A 19-story mixed-use building (residential, parking garage, and retail) that will take place as part of Phase 1 of the overall Mid-Pike Plaza project. Rockville, MD. \$70 million

### University of Maryland Baltimore

Towson University Campus Wide Site and Safety Phase 1: A variety of safety, infrastructure and site improvements were completed in the main academic precinct. Project specific components included a new main entrance off Towson Town Boulevard, relocation of University Avenue, new entrance plaza, pedestrian improvements, demolition of a lecture hall ramp and a new bridge between the psychology building and Hawkins Hall. Towson, MD. \$19.7 million

### **Mercy High School**

Science Department Renovation: Interior Renovation to the existing science department facility. Work includes mechanical, plumbing, electrical, lab casework, a sprinkler system, drywall and demolition. Baltimore, MD. \$1.5 million

### **Loyola Blakefield High School**

Wheeler Hall Renovation & Addition: 55,000 SF systemic renovation of Wheeler Hall, which includes classrooms, library and science rooms. Will also include the installation of a fire protection system throughout the building. A three-story, 9,000 SF end cap addition with seminar rooms, elevator and egress stair tower will be added. Towson, MD. \$8.2 million

### Calvert Hall College High School

- Multi-phased renovation project including classrooms, offices and gym/locker rooms. Each renovation included new mechanical units, replacement of exterior façade, finishes and interior offices. Baltimore, MD. \$10 million
- Social Studies Wing Renovations: Interior Renovations including mechanical system, and electrical work, sprinkler installation, new ceilings and flooring in all classrooms, new doors and hardware. Exterior renovation included replacement of existing exterior skin with precast panels and glass, and replacement of concrete sidewalks. Baltimore, MD. \$2 million

Exterior Renovation: Replace existing exterior skin with precast panels and glass. Replacement of concrete sidewalks.

### **Frostburg State University**

Lane (Student Union Building): Renovation of existing 65,000 SF building and addition of 10,000 SF to existing Student Union Building. Frostburg, MD. \$13 million

### **Capstone Development**

- Towson University West Village Student Housing Phase I: New construction of two wood-frame structures totaling 159,000 SF to be utilized as student housing. LEED\* Certified. Towson, MD. \$20 million
- Towson University West Village Student Housing Phase II: New wood-frame dorm project that mirrors Phase I. Towson, MD. \$26 million



### **JAY COUGNET**

# MULTI-FAMILY PRECONSTRUCTION / COST SPECIALIST

### **KEY QUALIFICATIONS**

- Joined Whiting-Turner in 1999. (Started as an intern with Whiting-Turner in 1997.)
- Entered construction industry in 1999.
- Entered senior living industry in 2004.
- Industry Excellence Preconstruction Coordinator in Senior Living
- Extensive senior living experience including preconstruction
- Creator of Whiting-Turner's Residential Options Program

### **PROJECT HISTORY**

### **Industry Excellence Preconstruction Coordinator in Senior Living**

Assembles and records cost data, researches design metrics, and tracks all senior living projects for the company internally. Consults with project groups nationally on current design trends and methods. Develops estimates and benchmarks all project estimates to our national database of completed projects.

### **Erickson Living**

New Providence CCRC: Estimating services for new ground-up CCRC in New Providence CCRC. Performed constructability reviews and developed conceptual, schematic, and design/development estimate for the owner. Final lump sum bid amounts came in within \$8,000 of proposed budgets. \$108 million

Charlestown New Assisted Living Building: Preconstruction and construction services for a new 121,500 SF, 96 unit assisted living facility on an existing campus. Performed schematic and design/development estimates for the owner. \$23 million

On-Call Conceptual Estimator: Develops conceptual through design/development estimating for future projects nationally for Erickson Living. Budgets include greenfield development, master planning, repositioning, and expansion of existing communities.

### **Springwell Senior Living**

The Homestead: Preconstruction services for a new 148,000 SF, 99-unit independent living building on an existing campus. Performed conceptual, schematic and design development estimates for the owner. \$25 million

### **Daughters of Charity**

Provincial House Transformation: Multi-phased 400,000 SF renovation within a fully occupied facility including skilled nursing, 42 independent living, and business functions. Central Plant replacement and upgrades. Emmittsburg, MD. \$27 million

### **Haven Nursing Home**

New 35,000 SF, three-story nursing home including 42 units with a total of 82 beds. Baltimore, MD. \$4 million

### Sisters of Bon Secours

Provincial House Renovations: Phased renovations within a fully occupied facility to redevelop an existing provincial house into a retreat center. Project included 70 guest rooms, 25-bed skilled nursing and assisted living, conference spaces, new commercial kitchen, and infrastructure upgrades/replacements. Marriottsville, MD. \$22 million

### **COMMERCIAL REAL ESTATE**

# THE MACKENZIE COMPANIES

# **FULL SERVICE COMMERCIAL REAL ESTATE**

For nearly half a century, MacKenzie has been providing commercial real estate services in the State of Maryland, and the Mid-Atlantic region. MacKenzie's expertise and trademark multi-disciplined approach allows us to create insightful strategies for each client, large and small, and implement these strategies with seamless precision. Our collaborative corporate structure and the diverse qualifications of our associates, which includes attorneys CPAs, developers, bankers, appraisers, and marketing professionals, provides a broad array of skill sets to draw from when preparing strategic initiatives for our clients and their properties.

Founded in 1968 as a development firm, MacKenzie is comprised today of seven firms that provide clients a competitive full-service platform of offerings in leasing, sales, investment sales, tenant and landlord advisory services, corporate and business consulting, commercial and residential development, general construction, property and asset management, debt and equity capital placement, and market research.

# BROKERAGE

### Landlord/Owner Representation

Whether you manage a portfolio of offices locally or nationally, our Real Estate Advisors will create and implement real estate strategies tailored to your business objectives and timing needs. Leveraging in-depth local market data and the multi-disciplined background of the MacKenzie Team, our associates help our clients increase the value of their property through aggressive marketing and a competitive leasing strategy, consistently achieving maximum occupancy levels.

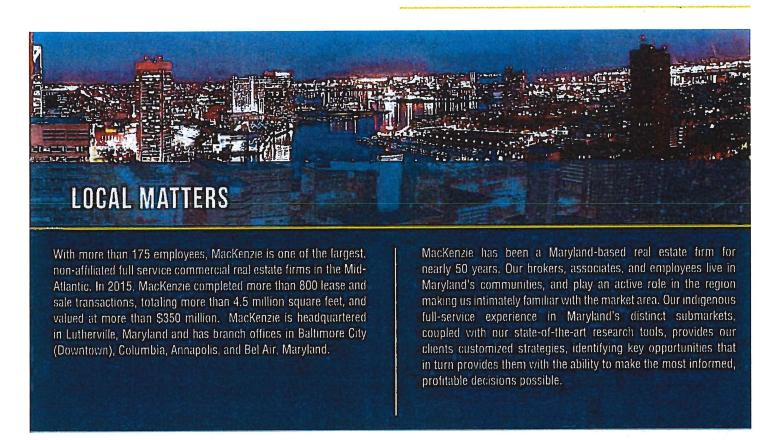
### **Tenant/Buyer Representation**

MacKenzie's experienced Tenant and Purchaser Advisors, often enlisted at no cost to the client, utilize in-depth market data, sophisticated lease and property evaluation tools, detailed comparables, and historical landlord, tenant, and sale transactions to assist tenants and buyers in designing long-term occupancy strategies. Our experienced consultants draw on their thorough knowledge of the market, including present economic conditions, landlord vulnerabilities, and competitive products, to provide our clients with formidable negotiating power.

### **Investment Sales**

MacKenzie is committed to helping investors maximize the value of their commercial real estate portfolio. Our Investment Sales team utilizes sophisticated financial modeling, Argus 14.0 cash flow modeling and comparable sale analysis to maximize values for institutional and local owners. We then tailor a customized approach to meet long-term acquisition or disposition objectives, optimizing financial results and exceeding client expectations. With experience in the purchase and disposition of retail, office, industrial, land, mixeduse properties, as well as 1031 tax deferred exchange transactions, we deliver investment opportunities for your consideration, or market properties to a targeted audience of qualified purchasers.

A long-term participant in Maryland's investment and brokerage communities, our advisors utilize comprehensive databases, established relationships with local and national investors, sophisticated marketing tools, and carefully crafted, property-specific sales campaigns, to present investment opportunities to appropriate purchasers.



# MANAGEMENT

MacKenzie Management Company, LLC, a division of The MacKenzie Companies, is a full-service property and asset management provider specializing in the management of office, medical, retail, industrial, and mixed-use properties. Drawing on nearly 50 years of experience, our organization currently manages more than 105 projects, comprising over seven million square feet of space throughout the Baltimore Metropolitan area.

As owners ourselves, we understand the important role proficient management plays in an investment property. We apply this perspective to every commercial property we manage, integrating planned physical maintenance and improvements, detailed financial analysis and budgeting, and proven tenant retention strategies to maximize investment returns. This proven and proactive "turnkey" approach goes beyond typical property management, giving owners the support they need to concentrate on high-level decision making while insulating them from day-to-day property functions.



8.5 MILLION SF MANAGED

1,200+ TENANTS

45+
MANAGEMENT STAFF

**60+**BUILDING ENGINEERS

# JOHN HARRINGTON

SENIOR VICE PRESIDENT/PRINCIPAL

2328 W. Joppa Road, Suite 200 Lutherville, Maryland 21093 410.494.4863 jharrington@mackenziecommercial.com



As a Senior Vice President and Principal of MacKenzie Commercial Real Estate Services, LLC and MacKenzie Retail, LLC, John Harrington specializes in commercial leasing and site selection, as well as bulk land sales and development. He also focuses on the representation of retail landlords and tenants in the Maryland market and directs Mackenzie Retail, LLC. Prior to joining the firm in 1993, John was a regional vice president with Merrill Lynch Realty and spent 11 years as the director of leasing and acquisitions for the DeChiaro-Rachuba Group, a firm that built and owned numerous office buildings, apartments, shopping centers, hotels, and developed thousands of homes and home sites throughout the Mid-Atlantic region. He has over 40 years of experience in all facets of residential development and commercial real estate.

John is a lifelong resident of the Baltimore area and a graduate of the University of Maryland, College Park.

### **Transactions**

- Redevelopment and Leasing of the Towson Town Center (Lease)
- > Baltimore Air Park to Richmond American Homes (Sale)
- > Hagers Crossing to NV Ryan& Lennar Homes (Sale)
- Bonnie View Country Club to Beazer Homes (Sale)
- > Ambulatory Care Center of UCHS (Lease)
- Redevelopment, Leasing and Sale of Shops at Kenilworth to Greenberg Gibbons Commercial (Lease/Sale)
- > Redevelopment & Leasing of Centre at Golden Ring (Lease)
- Meadows of Ellicott City to Orchard Development Company (Sale)

### Represented Clients

\$55 million

\$19 million

\$38 million

\$15 million

\$21 million

\$30 million

\$35 million

\$15 million

- > Petrie Ross Ventures- Annapolis, MD
- > First Mariner Bank- Baltimore, MD
- > Obrecht Properties, Inc. Timonium, MD
- > Towne Properties, Inc.- Cincinnati, OH
- > Ryland Homes-Columbia, MD
- > NV/Ryan Homes- Columbia, MD
- Goodwill Industries of the Chesapeake-Baltimore, MD
- > Hill Management Company- Timonium,
- > Planet Fitness Philadelphia, PA
- > CVS Pharmacies- Woonsocket, RI
- > Starbucks Coffee Co. Seattle, WA
- > Vangard Commercial Development -Baltimore, Md
- Carlson Restaurants/TGI Fridays -Dallas, TX
- > Royal Farms Baltimore, MD
- > Hamilton Bank Baltimore, MD
- Greenberg Gibbons Baltimore, MD

### **Industry Achievements**

- > Who's Who in Commercial Real Estate, awarded by The Baltimore Business Journal
- > Lifetime Member Realtors Million Dollar Association
- Graduate- Realtors Institute of Maryland
- > Baltimore's Top Brokers awarded by the CoStar Group

### **Professional Memberships**

- International Council of Shopping Centers
- > Homebuilders Association of Maryland
- > Board Member- Greater Towson Committee
- > Board Member- Archbishop Curley High School





# JOHN SCHULTZ

Senior Vice President | Principal

2328 W. Joppa Road, Suite 200 Lutherville, Maryland 21093 410.494.4894 jschultzæmackenziecommercial.com



John Schultz, a Senior Vice President/Principal with MacKenzie Retail, LLC, specializes in the representation of local and national retailers and landlords in the Baltimore/Washington market. A member of MacKenzie's distinguished Retail Team since 2004, John's focus includes leasing and investment sales, tenant advisory, and consulting. As a Principal, John is directly responsible for providing guidance and mentorship to junior team members, while maintaining and promoting the MacKenzie brand. In addition to these leadership duties, he continues to provide his clients with superior advisory services through the adoption and implementation of emerging geographic information systems (GIS) technologies. Utilizing this innovative tool to blend corporate data and a deep breadth of commercial market knowledge, John provides his clients the foremost in location analytics.

Prior to joining MacKenzie Retail, John worked for MacKenzie Contracting Company, where he was responsible for managing multiple construction build-outs. Together, his real estate experience and construction background allow him to provide unique solutions and insightful strategies for landlords and tenants. John is a native of Cleveland, Ohio, and attended St. Lawrence University, in Canton, New York.

### Tenant Representation Local & Independently Owned Franchises

- > Brick Bodies Fitness\*
- > Planet Fitness\*
- > Edible Arrangements\*
- > Gino's Burgers & Chicken
- > Goodwill of the Chesapeake\*
- > Royal Farms
- > Atwaters Cafe
- > Bikram Yoga of Baltimore\*
- > Cloud 9 Clothing
- > Corbon Salon
- > Crimson and Clover Floral Designs
- > Lax World
- > Ojas Wellness Center
- > Eddie Jacobs Clothier
- > Express Care of Maryland\*
- > Kiddie Academy\*
- > Shadowland Entertainment
- > Palm Beach Tan

### Tenant Representation National Retailers

- > Calico Corners\*
- > CVS/Caremark\*
- > Valvoline Instant Oil Change\*
- > United Optical\*
- > GNC\*
- > Select Comfort Corporation
- > Taco Bell

# Professional Memberships & Acknowledgements

- > International Council of Shopping Centers
- > Retail Brokers Network
- > CoStar Power Broker, 2006 2014
- 2013 Planet Fitness Broker of the Year, Runner Up

### **Landlord Representation**

- > Stewart Properties
- > Ward Properties
- > Greenebaum & Rose
- > Merritt Properties
- > BTR Capital
- > Obrecht Properties
- > MacKenzie Companies
- > COPT
- > MS Development Company
- > Foulger-Pratt
- > Kettler, Inc.



<sup>\*</sup>Multiple Transactions

### **ENERGY FINANCING**



### **Urban Ingenuity Company Background**

Urban Ingenuity is a clean energy finance company that serves as a developer and administrator of innovative energy finance programs, and as the financier of clean and efficient energy infrastructure at both the building and community scale. Urban Ingenuity was founded as a partnership between Urban Atlantic and PEAR Energy (Pollin Energy And Retrofits). Urban Atlantic is a Bethesda Maryland based real-estate developer with extensive experience in structured finance, infrastructure development and neighborhood revitalization. PEAR Energy is an Amherst, Massachusetts based solar energy project development and finance company, who's Founder and President Robert Pollin is a noted economist and member of the prominent Pollin Family of real estate developers. With PEAR Energy, Urban Ingenuity is involved in structuring solar tax equity investments through long-term Power Purchase Agreement contracts and other financial structuring vehicles, with a special focus on low and moderate income households.

Urban Ingenuity served as the lead partner in structuring the financing, technology development, and project implementation for all clean energy infrastructure in the redevelopment of the former Walter Reed Army Medical Center in Washington DC. This project includes a series of Combined Cooling, Heating and Power (CCHP) or "Tri-Gen" energy centers, integrated with extensive solar photovoltaic and solar thermal resources, district heating and cooling, and deep building energy efficiency investments. This micro-grid project is one of the most advanced micro-grid proposals in the country, and is slated to begin construction early in 2017. In this capacity, UI and its partners oversaw all aspects of planning and pre-development, including engineering analysis, energy load modeling, equipment costing, and integrated financial modeling. In addition, UI led a successful design and procurement process including coordinating sensitive partner relationships with local government and utility regulators, site component developers, and the administration of an RFP to select a final energy developer to implement and own the district energy system for the site.

Urban Ingenuity lead a team that completed a detailed siting analysis and market study of microgrid potential across the District of Columbia, and is now receiving grant funding from DC government to provide "microgrid extension services" providing technical assistance to large scale real estate development projects across the District, assisting site developers in understanding the economic and technical potential for district energy as part of their developments. In addition, Urban Ingenuity is advising several other regional district energy projects that are in earlier stages of development and helping to support financial structuring of debt and equity into clean energy projects. UI's focus on resilient energy installations also includes large scale solar plus battery storage projects for property owners ranging from sports stadiums to public housing authorities, to universities and community based non-profit institutions providing supportive services to low income residents. In this work, UI has worked closely with many non-profit affordable housing developers and debtstructuring partners including Enterprise Community Partners and the National Housing Trust. With Enterprise, UI has completed several pieces of analysis on resilient energy infrastructure for the New York City Mayor's Office of Recovery and Resilience.





Urban Ingenuity is a national leader in Property Assessed Clean Energy (PACE) financing for commercial and multifamily real estate. Urban serves as the Program Administrator for Washington DC's PACE financing program, working on behalf of the District's Department of Energy and the Environment (DOEEE). In this role, it develops and delivers dedicated financial products and custom capital solutions to commercial building owners in the District of Columbia to fund clean energy retrofits and district energy projects. Through DC PACE, Urban Ingenuity is authorized by statute to issue up to \$250 million of bonds for funding energy efficiency and renewable energy projects in the nation's capital. Through this work, Urban Ingenuity has developed specific expertise in working with nonprofit property owners and developers of affordable multifamily housing, completing the nation's first PACE financing of an affordable multi-family housing project, first HUD approved use of PACE in publically subsidized affordable housing, and the first use of tax-exempt financing for PACE.

Urban Ingenuity is also a member of the team that was competitively selected to administer Montgomery County's Commercial PACE (C-PACE) program. In this role, Urban is a partner to the County's Department of Environmental Protection and Department of Finance, specifically focused on assisting the C-PACE program in serving "CivicPACE" customers in the affordable housing and nonprofit sectors, facilitating project underwriting, lender education and engagement, capital sourcing, and underwriting projects to HUD financial and project development standards. In addition, UI has developed dedicated tools for both PACE secured and traditional solar Power Purchase Agreements (PPAs), specifically designed to meet the financial structures and credit underwriting challenges of non-profit affordable housing developers.


Urban Ingenuity, working with Urban Atlantic, has extensive private capital relationships to bring to bear in exploring the feasibility of micro-grids, resilient energy and battery storage projects, and the aggregation of solar energy projects. Urban Atlantic's financial services work includes six consecutive federal New Market Tax Credit awards, structuring over \$2 billion in financing. It has raised over \$700 million in the past six years from tax credit and market rate investors and lenders. In the past five years, Urban Atlantic has structured financing to implement over 60 acres of infrastructure projects including the redevelopment of the Arthur Capper Carrollsburg property and Rhode Island Row town center re-development in Washington DC, and master development of the New Carrolton, Maryland transit oriented development project, with projects across the mid-Atlantic region.

The Urban family of businesses is expert in creating public-private finance structures that maximize public funds and enhance community impacts. The firm has financed over a Billion in community developments utilizing New Markets Tax Credits (NMTC), Low Income Housing Tax Credits (LIHTC), FHA debt, Tax-Increment Financing (TIF), Payment-in-Lieu-of-Taxes (PILOT), taxable and tax-exempt bonds, state and local debt and grant programs and conventional debt and equity. Most recently, in the midst of one of the greatest economic crises in decades, the firm was able to close on the \$108 million Rhode Island Station project in partnership with the DC Government, combining a FHA mortgage with NMTC's, a PILOT and a ground lease structure with the Washington Metropolitan Area Transit Authority.



### **EXPERIENCE**

### Microgrid Development in Washington, DC - The Parks at Walter Reed



Urban Ingenuity served as the lead energy development partner to the real estate development team for the site of the former Walter Reed Army Medical Center in Washington DC. UI and its partners oversaw all aspects of microgrid architecture, planning, and predevelopment including: site planning, engineering analysis, energy load modeling, equipment costing, and integrated financial modeling, and the administration of an RFP to select a final energy developer to implement and own the microgrid and district energy system for

the site. Current project designs include development of multiple co-generation facilities to supply heating, cooling, and electrical energy through a closed-loop district-energy system including an island-able microgrid to 3 million square feet of real estate on a 66+ acre campus in the heart of the nation's capital.

### **Maryland District Energy System Development**

Urban Ingenuity works with the developer of a mixed-used urban site in Maryland to support the deployment of a private district energy system that will serve more than 10 million square feet of new construction. Urban Ingenuity completed regulatory analyses, and is now proceeding to conceptual microgrid design and financial feasibility analysis, along with continued support on legal and regulatory negotiations with the utility and other key players.





### Team:

### **Bracken Hendricks | Chief Executive Officer**

As CEO and founder, Bracken leads the implementation of Urban Ingenuity's vision: to finance and develop advanced energy infrastructure projects that speed the clean energy future. Bracken is a proven leader in designing programs that deploy energy efficiency, renewables, and distributed energy within the built environment, working in the private sector and with federal, state and local governments. Bracken is a senior fellow with the Center for American Progress, working on policy solutions at the interface of clean energy and economic development. He has served as an advisor to former President Bill Clinton and the Clinton Foundation on issues of job creation, energy innovation, and resilient urban development, and he helped establish the US Department of Energy's Better Buildings Challenge as well as clean energy portions of the American Recovery and Reinvestment Act. He was a founding Executive Director of the Apollo Alliance for good jobs and energy independence. Bracken holds a dual Master's degree in public policy and urban planning from the Harvard Kennedy School.

### Ian Fischer | Chief Operating Officer

As COO and co-founder, Ian leads Urban Ingenuity's organizational structuring, strategic planning, financing programs, and energy performance contracting implementation. Prior to UI, Ian was the Vice President of operations at Clean Energy Solutions, Inc. (CESI), an energy efficiency consulting firm serving municipalities with the design and early implementation of comprehensive energy efficiency, renewables and water conservation financing programs and initiatives. Ian has extensive experience in municipal program design and delivery, clean energy finance, financial modeling, and economic development. Ian holds an MBA from the Yale School of Management and a BA in Biology from Brown University.

### Shalom Flank | Microgrid Architect

Shalom Flank, PhD., became the nation's first "microgrid architect" a decade ago, as Pareto Energy's Chief Technology Officer. Dr. Flank has managed all technical and engineering aspects of Pareto's microgrid projects, from initial assessments and conceptual design, through full engineering and implementation. He has also overseen the development of Pareto's proprietary microgrid systems, such as the GridLink nonsynchronous interconnection technology. Dr. Flank was trained at MIT, where he studied energy engineering, economics, and policy. Dr. Flank has been a frequent advisor to commercial companies and public agencies on energy technologies, from helping the National Science Foundation assess the commercial viability of new photovoltaic and fuel cell technologies to working with cutting-edge companies commercializing clean energy and energy efficiency technologies. He served for a number of years as a program manager at the Defense Advanced Projects Agency (DARPA) and as a staff member at Lawrence Livermore National Laboratory and the U.S. House of Representatives, and has held appointments at Harvard and MIT.

### **ENERGY CONSULTANT**



### Why Choose BITHENERGY?

BITHENERGY, Inc. offers intelligent strategies and full implementation services for managing energy consumption, smart grid infrastructure build-out, and the development of renewable energy systems. A certified Minority Business Enterprise (MBE) and Disadvantaged Business Enterprise (DBE), BITHENERGY solves complex energy challenges with innovation and bold vision.







WIND GENERATION



ENERGY INFORMATION SYSTEMS




**ENERGY CONSULTING** 

### **Award Winning Energy Solutions**

BITHENERGY, Inc. is an award-winning energy engineering and technical services consulting firm that maximizes the business value and efficiency of each unit of energy produced and consumed. Last year, BITHENERGY was ranked 49 out of 400 Top Solar Contractors, and 8th out of 50 Top Solar Developers, by Solar Power World. We offer our government, corporate, and residential clients intelligent strategies, advanced information systems, innovative technologies, and full implementation services for managing energy consumption, smart grid infrastructure build-out, and the development of renewable energy systems. BITHENERGY solves complex energy challenges with innovation, bold vision and great attention to detail.







### **Daniel Wallace**

VP of Business Development

Mr. Wallace is an energy engineering professional with more than eleven years of relevant experience in energy engineering, renewable energy systems development, program management, financing strategy, systems implementation and integration, and operations and maintenance (O&M). Structuring complex renewable transactions including wholesale to retail and VANM projects throughout the United States and internationally. Mr. Wallace is responsible for managing a team of professionals who provide all renewable energy project development and management under all Bithenergy services, including renewable system financial modeling, construction financing, and debt/equity structures for multiple multimegawatt utility scale projects. Daniel brings unparalleled experience and international presence to Bithenergy's team.

### Relevant Project Experience

### Chimes International, Maryland

Bithenergy

Designed a 700kW solar energy system on the Chimes International campus in Baltimore, MD. Chimes International was seeking to stabilize its energy prices and to enhance its "green" image and strategy. Bithenergy completed a ground mount array and three rooftop solar arrays. Bithenergy developed, constructed, and is managing the facility under a 20 year power purchase agreement with Chimes. Services provided include: design, construction, and management of solar energy system.

### The Nixon's Farm Solar Incubator / HRES Training Facility, Maryland

Bithenergy developed a renewable energy project located in Howard County, MD. The project includes: 10 MWAC solar photovoltaic facilities, and a Hybrid Renewable Energy System (HRES) training facility dedicated specifically to green technology training for youths and veterans.

### Coppin State University, Maryland

Bithenergy

Coppin State University wanted to add solar to their campus in order to offset their utility bills and become a leader in renewable energy for surrounding universities. Services provided include project management, AC electrical, and DAS monitoring system.



### Employee Highlights

47MW of renewable energy projects
Microgrid Specialist
Community Solar Integrator
VANM Expert

### **Project Role**

Mr. Wallace is responsible for all renewable energy project development and management, including design, construction, and implementation of multi-megawatt projects

### Education

M.S. in Electrical Engineering (pending)
Johns Hopkins University

B.S. in Electrical Engineering
Virginia Polytechnic and State University

### ROBERT L. WALLACE

### BITHGROUP TECHNOLOGIES, INC.



#### **EDUCATION**

Dartmouth College, M.B.A. Master of Business Administration, 1984

University of Pennsylvania, B.S.M.E Bachelor of Science in Mechanical Engineering and Applied Mechanics, 1978

Sojourner-Douglas College, Doctorate of Humane Letters, 2000

### YEARS WITH FIRM

24 years

#### **BOARD MEMBERSHIPS**

- Mayor's Coalition on Supplier Diversity and Inclusion
- State of Maryland Economic Development Commission
- Baltimore Workforce Investment Board
- Central Regional Minority Supplier Development Board
- Kennedy Krieger Institute
- American Association of Blacks in Energy
- Global Vessels, Inc.
- State of Maryland Information Technology Board
- State of Maryland Advanced Technology Commission
- State of Maryland Minority Business Reform Commission
- NMSDC Maryland/Virginia/DC Chapter
- Maryland Liberia Sister Cities
- Columbia Union Adventist Service Industries

Robert L. Wallace, a native of Baltimore, has over 30 years of experience in a broad mnge of engineering disciplines and stmtegic information technologies. Mr. Wallace is the founder of numerous companies and is an internationally recognized expert in entrepreneurship development, technology implementation, and urban economic development. He, along with his international team of technology subject matter experts, have built up an impressive track record and background in the following technological areas:

- » Energy Engineering
- » Energy Information Systems
- » Renewable Energy Systems
- » Wireless Engineering and Security
- » Network Engineering and Security
- » Health IT Systems
- » Biometrics
- » IP Telephony

Mr. Wallace is an internationally known and respected entrepreneur, business consultant, and published author. He has advised Mayors, Governors, and corpomte executives on the issues of technology implementation, enterprise architectures, system development, and stmtegies for maximizing operating efficiencies and governmental operations via strategic investments in technology. He is the immediate past chairman of the State of Maryland Information Technology Board (ITB), which advises the Governor and the State CIO on information technology matters. He also served as IT Consultant to the Information Technology Board (ITB) of Baltimore City Government. As a member of the Governor's Advance Technology Commission for the State of Maryland, Mr. Wallace helped to chart a framework for the flourishing of the hi-tech economy in Maryland. This commission worked to identify the strengths and weakness of Maryland's business climate, assessing successful initiatives in other pro-business states and submitted detailed recommendations to the Governor for igniting further growth in Maryland's hi-tech economy. Wallace has earned special recognition from local, state, national and international governments for his work in technology implementation and entrepreneurship development.

### **ENERGY CONSULTANT**

### **ABOUT POWER52**

#### WHY CHOOSE POWER52?


Power52 is a Baltimore based company established to provide technical and development services to create renewable energy projects aimed to reduce the cost of energy for low-income communities and families. Power52 solves complex energy challenges with innovation and bold vision.

The renewable energy projects created allow our organization to offer jobs for low-income individuals in disadvantaged communities that are struggling financially; training for those interested in pursuing a career in the renewable/energy sector as well as scholarships for those individuals unable to attend a trade school or college due to lack of financial resources.

In addition, Power52 is a registered supplier in MD, VA, MASS, NY, NJ, PA, DEL, and parts of NC. As a Power Supplier, Power 52 focuses on supplying affordable clean energy to moderate and low-income households prominently located in distressed communities. By registering to receive clean energy from Power52, our residential customers not only save money, they directly impact the training and job creation programs associated with the construction of community based solar generation facilities.

P52 commercial partners also participate in building community based training and job creation programs. As a commercial partner, your solar generation facility will be constructed and maintained by participants/graduates of the Power52 training program. Jobs for the local community, energy savings for our P52 partners.

POWER52 PROVIDES
AFFORDABLE SOLAR POWER
TO INNER CITY COMMUNITIES,
BUILT BY THE RESIDENTS FOR
THE RESIDENTS.



### SERVICES



### **SOLAR PRODUCTION**

Power52 programs generate 100% solar power exclusively for low income residents. These facilities are built directly in the communities they serve by the residents living there.



### TRAINING PROGRAMS

Power52 is not only about providing affordable solar power - it's about educating and training the people it impacts. Much like the power itself, the future and opportunities of those it benefits should be sustainable too.



### COMMUNITY RE-INVESTMENT

Power52 transforms abandoned inner city lots into attractive solar facilities which provide training, employment opportunities and affordable power. It creates strong, proud, and invested communities.



### **CARBON OFFSET**

Helping future generations is one of Power52's primary goals and lowering our carbon footprint through clean energy is just one of the many ways the program does so.



#### JOB CREATION

Creating sustainable community well-being is about jobs, and through Power52's programs there are many opportunities available for the community members involved.



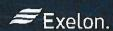

















### PROJECT EXPERIENCE

### MASSACHUSETTS SOLAR PROJECTS\*

These projects include four separate locations throughout the state. The systems are ground mount solar power plants located across 4 different municipalities, totaling 7.4MW. Each ranging in size from a 400kW system up to a 3.7MW solar module install. The project sites vary from greenfields to landfills. Each project entered into a separate PPA. The team structured the financing for all 4 systems, worked with the developers and the municipalities to finalize and execute the PPAs, and managed the construction of all four sites.

\*Projects mentioned were developed by Rob D, Wallace, Director of Technical Sales at Bithenergy.



### **CHIMES ROOFTOP\***

This project consist of a four phase, 3.4 MW solar power solutions for, Baltimore based, Chimes International. The CHIMES portfolio includes four rooftop systems and two ground-mounted system located between Baltimore City, Baltimore County, and Howard county sites. Additionally, after the completion of phase 4 of the CHIMES solar solution, CHIMES International will be one of the first carbon neutral or post carbon economies in the country. The team originated, arranged financing, managed construction, and negotiated/executed the 20 year PPA for CHIMES International.

\*Projects mentioned were developed by Rob D. Wallace, Director of Technical Sales at Bithenergy



### TEAM AND CONTACT

### **ROB D. WALLACE**

PRESIDENT AND CEO, POWER52 INC.

Rob (Daniel) Wallace is the Founder and a Principal in Power52 Inc. and Chairman of the Power52 Foundation board, with over 70MW of solar and clean energy projects under his belt. As both an Electrical & Energy Engineer, project manager and business consultant, Mr. Wallace has over 11 years experience in program management, renewable energy systems design and development, systems implementation, training and technology management. Mr. Wallace also has worked in the power market, focusing on frequency response, energy arbitrage and battery storage.



### **RAY LEWIS**

VICE PRESIDENT, POWER52 INC.

Ray Lewis is a Principal in Power52 Inc. and serves as Co-Chair on the Power52 Foundation board. Ray Lewis was born in Bartow, Florida, in 1975. The oldest of five children, Lewis became a football star at Kathleen High School and was recruited to play at the University of Miami. In 1996, Lewis was a first-round pick of the Baltimore Ravens. He led the team to a Super Bowl victory in 2000, and was named Defensive Player of the Year that same season. In 2013, Lewis led the Ravens to another Super Bowl victory. He retired in 2013.



POWER52, INC. 3545 ELLICOTT MILLS DRIVE ELLICOTT CITY, MD 21043 PHONE: 410 203 1255

EMAIL: INFO@POWER52.ORG

FACEBOOK, INSTAGRAM, TWITTER:

@POWER52OFFICIAL

### SUSTAINABILITY CONSULTANT

### **JASON S. JANNATI**

### SUSTAINABILITY AND COMMUNITY DEVELOPMENT DESIGN



- » Renewable Power
- » Development Vertical Farming Policy and Advocacy

Jason's main focus is to redevelop real estate to produce clean power and clean food. By integrating renewable power systems and urban agriculture strategies, society can

be revitalized to become more resilient, sustainable and economically viable.

- » Team Management
- » Project Management

### **PROJECTS**

**EXPERTISE** 

FT. MEADE HOUSING

2,700+ energy + water upgrades among base housing

#### **EDUCATION**

Howard Community College, Columbia, MD - Associate's Degree September 2004- June 2006.

### **TOTAL YEARS EXPERIENCE**

1

### **AWARDS**

- » Baltimore Sun Top 10 Under 30 to Watch
- » 2011 SBA Young Entrepreneur of the Year.
- » Honorary Resolution by Howard County Council for Job Creating
- » U.S. Chamber Blue Ribbon Small Business Award
- » Empact Too's List of Top Too Entrepreneurs

### LAND USE ATTORNEY

### **TODD D. BROWN**

### ATTORNEY | SHULMAN ROGERS GANDAL PORDY ECKER



Todd D. Brown is well-known for his client focus, detailed knowledge of the people and processes affecting land use and for delivering successful results in a timely, predictable manner. He regularly guides individuals, local, regional and national clients and their technical consultants through complex legislative, master plan, zoning, subdivision and site plan approval processes in Howard County and Montgomery County, Maryland.

With more than 27 years' experience, Todd graduated from the University of Maryland School of Law with honor, has received Martindale Hubbell's AV Preeminent rating (highest level of professional excellence), and is recognized as a Top Rated Lawyer in Land Use and Zoning. He has also been honored with multiple selections on the Maryland SuperLawyers listings, which recognize the top five percent of attorneys in the area.

#### **EDUCATION**

University of Maryland School of Law, J.D., with honors, 1989

University of Maryland, B.S., 1984

### **BAR & COURT ADMISSIONS**

- Maryland
- District of Columbia

### **HONORS & AWARDS**

- Maryland State Bar Association, 1989-Present
- Montgomery County Chamber of Commerce, Board of Directors
- Howard County Chamber of Commerce
- Salvation Army Advisory Council for Montgomery County
- Greater Bethesda-Chevy Chase Chamber of Commerce, Past Member, Board of Directors
- Greater Silver Spring Chamber of Commerce, Past Member, Board of Directors
- Silver Spring Urban District Advisory Committee
- Maryland-National Capital Building Industry Association, Member
- Legislative Liaison Committee
- Development Review Process Subcommittee
- M-NCPPC Ad Hoc Committee

#### REPRESENTATIVE MATTERS IN HOWARD COUNTY

- » Downtown Columbia Drafting and approval of the Downtown Columbia Master Plan, Downtown Redevelopment Zoning Regulations, Adequate Public Facilities Act, and other legislation for the mixed-use redevelopment of the Town Center of Columbia, Maryland. Master Plan and Zoning Authority has been obtained for an additional 14 million square feet of development, including 4.3 million square feet of office, 1.25 million square feet of retail, 6,244 residential units and 640 hotel rooms.
- » Downtown Columbia Drafting and approval of the Development Rights and Responsibilities Agreement (DRRA) that governs the redevelopment of Downtown Columbia.
- » Downtown Columbia Area 7 Crescent Neighborhood Final Development Plan approval for the New Cultural Center containing 112,346 square feet of cultural uses, including a new 360-seat dinner theatre and two black box theaters (450 seats), and 202 residential units.

### VERTICAL FARM ENGINEER

### **PENNY MCBRIDE**

### FOUNDER | VERTICAL HARVEST



#### **EDUCATION**

Antioch University, 2004

Colorado State University B.A. Political Science; Sociology Minor, 1986

### **YEARS WITH FIRM**

13 years

### **CERTIFICATIONS**

- Home Energy Rating Specialist Rater (HERS), 2009 Certified as a HERS Rater to energy model and inspect residential homes to meet the guidelines set by the Department of Energy
- Leadership in Energy and Environmental Design for Homes (LEED-H), 2008
   Certified as LEED-H Rater. Oversaw compliance measures with builders, architects and subcontractors to eet United States Green Building Council certification standards.
- Leadership In Energy and Environmental Design Accredited Professional
- Certified LEED-AP by the United States Green Building Council
- Seattle City Light 2003-2004
- Sustainable Building Advisor Certification Program
- Natural Home Building Certificate Program

### **EXPERIENCE**

- » Conceptualized and developed idea of three-story hydroponic greenhouse
- » Raised \$3.8 Million in capital through equity, donations and grants for business start-up and construction capital
- » Managed the business development process with an \*LC3 model (see footnote)
- » Fostered community partnerships for fundraising, program partnerships and product development
- » Implemented an integrated employment model to hire citizens with developmental disabilities
- » Established customer base for sale of produce with restaurant, grocery and regional distribution partners
- » Developed product list of produce to be grown at the greenhouse
- » Identified and procured products for sale in on-site retail space
- » Developed start-up protocol for greenhouse staff and production measures necessary to meet start-up goals

### **MAJOR PROJECTS**

### GRAND TETON NATIONAL PARK WASTE UTILIZATION STUDY, 2011

Assessment of organic waste in Grand Teton National Park; categorized organic waste sources and outlined methods for processing and utilizing materialin a cost effective manner to reduce future fee's and impacts of hauling while creating an end product.

### **ROCKY MOUNTAIN BIOCYC/E CONFERENCE, 2009**

Collaboratively organized a multi-day conference focused on the utilization of organic material regionally and nationally. Facilitated workshops, speakers and industry representatives for an overview of existing programs and opportunities.

### LEED-H AND HERS CONTINUING EDUCATION UNIT (CEU) COURSES, 2008


Facilitated and organized CEU courses for Realtors, builders and architects focusing on LEED-H and HERS standards.

### PROJECT COORDINATOR FOR FOOD WASTE PILOT PROJECT, 2007

Recognized as the New Recycling Program of the Year by Wyoming's Solid Waste and Recycling Organization.

#### YELLOWSTONE BUSINESS PARTNERSHIP, 2006

Design team member for the Greater Yellowstone Framework for Sustainable Development, a regional framework for sustainable building and development targeting regional issues.




Howard County, Maryland Department of Planning and Zoning October 2016



### CONTENTS

INTRODUCTION	DN       1         rview       1         d and History       3         c Conversation       9         ustainability       11         v Spaces       12         d Site Design       12         DIAGRAM       13         LAND USE       15         Zoning       15         zert Redevelopment Process       17         ent Standards and Land Use       21         d Use       22         TO ACHIEVE PLAN OBJECTIVES       23
Background and History	9
Objectives	11
Connectivity Community Spaces	11 12
CONCEPTUAL DIAGRAM	13
Village Center Redevelopment Process  Development Standards and Land Use  Future Land Use  TECHNIQUES TO ACHIEVE PLAN OBJECTIVES	
Land Disposition	
APPENDIX A – PRELIMINARY CONCEPT PLANS	
APPENDIA D = FREUEDENIO	



Aerial of Long Reach Village Center and surrounding community, looking east

### INTRODUCTION

### **Project Overview**

### Plan Purpose

The purpose of the Relmagine Long Reach Village Center Plan is to document Howard County's objectives for revitalization of the Long Reach Village Center (LRVC), potential land uses, and potential techniques the County may use to facilitate revitalization.

The plan builds upon many months of community conversation as well as previous plans and studies.

Rather than identifying one preferred concept for a revitalized LRVC, the plan presents multiple concepts for illustrative purposes only. These concepts are provided in Appendix A. The County recognizes that many different concepts, including those not specifically documented in the plan, could meet the County and community's objectives for a revitalized LRVC.

### Plan Area

The plan area includes all of the area bound to the north by Cloudleap Court and Tamar Drive; to the east by Foreland Garth; to the south by the Longwood Apartments; and to the west by the Timbers Apartments and Route 175. This area encompasses 19.1 acres.

As of the writing of this plan, Howard County owns 7.7 acres within the plan area, which includes the former Safeway grocery store space and the in-line retail and upper-floor office space. Columbia Association owns the Stonehouse and Columbia Art Center and related parking as well as several open space parcels. The plan area also includes several smaller parcels owned by separate entities.

The plan area is the same area identified by the Howard County Council as an Urban Renewal Area, as shown on Exhibit B within County Council Resolution No. 22-2014.



Property owned by Howard County, plan area, and property owners within the Relmagine Long Reach Plan area

### **Background and History**

Long Reach Village Center opened in 1974 to serve the Long Reach Village residents with a grocery store anchor, retail shops, restaurants, and the Stonehouse community center.

Before the LRVC opened, early village residents came together in a town meeting and voted for an arts and crafts theme for the village center. When the LRVC opened, it included a visual art center in keeping with that theme. Columbia Association's Art Center now operates within LRVC.



An early photo of Long Reach Village Center, courtesy of Columbia Archives – a service of Columbia Association

For decades, the LRVC provided the everyday shopping needs of village residents with little area competition.

### **Recent Events**

In recent years, new grocery options have emerged in close proximity to the LRVC. Five grocery stores are within a six-minute drive of the LRVC, including two Giant stores, a Food Lion, Trader Joe's, and Wegmans.

Amidst this expansion in nearby grocery store competition, in 2011 the Safeway grocery store closed its store in the LRVC. Family Market, an ethnic grocer, opened briefly, but closed in mid-2013. The anchor space then sat vacant, and the shopping center showed signs of disinvestment.

Facing decline of the shopping center, and given concerns about vacancies, poor maintenance, security and impact on neighboring property values, members of the community asked for County involvement.



Vacant grocery space within the LRVC

On March 5, 2014, the Howard County Council passed legislation that declared the Plan Area to be an Urban Renewal Project area.

In October 2014, Howard County purchased a portion of the Long Reach Village Center (excluding the former Safeway building). In February 2015, the County purchased the Safeway building.



Neglected LRVC message board

### **Overall Market Trends**

In 2014, Howard County Government and Columbia Association completed a market study of Columbia's village centers and their relationship to the former GE Appliance Site and the Dobbin Road and Snowden River Parkway commercial areas.

The Columbia Market Study, prepared by a consultant team led by Retail and Development Strategies, LLC, assessed the village centers individually and offered recommendations for future uses.

### Columbia Market Study Findings for LRVC

- Nearby grocery operators present far more competition for the LRVC than other village centers
- Closure of two prior grocery operators at the LRVC has had a significant effect on the center's competitive position, and the grocery-anchored village center model may no longer be viable
- Design of the LRVC does not meet contemporary planning and design principles, which would place the center and retail closer to roadways in more visible locations

### Columbia Market Study Recommendations for LRVC

- A shift in use from primary retail to community and institutional uses is warranted
- An arts theme is one opportunity for the LRVC that would complement the Columbia Art Center
- Design updating and enhancements are needed for storefronts, signs, facades, landscaping, and the entrance to Columbia Art Center should be more visible

 Potential redevelopment of the LRVC could include new housing, though timing of any new housing will depend on market response to precedent residential development in Wilde Lake, as well as the pace of absorption of new housing in Downtown
 Columbia



Coin laundry shop in LRVC



Frontage of Columbia Art Center

### **Market for the Arts**

In 2015, Howard County Government completed an evaluation of the need for arts facilities in Howard County.

Prepared by Webb Management Services, the *Needs Assessment for Arts Facilities* specifically addresses the opportunities for a revitalized LRVC in addition to the redevelopment of Downtown Columbia.

The study concluded that different types of arts facilities make sense in Downtown Columbia versus the LRVC:

- For Downtown Columbia, a new performance and education center would function as a high-profile regional facility
- For the LRVC, there is an opportunity for artist-focused facilities for working, selling, teaching, sharing, building, storing, administering and even living

The study went on to suggest specific types of spaces for the LRVC:

- Artist work/sell/exhibit (and perhaps even live) space, to include: 10 or more artist studios, shared storage, exhibition space, retail space, and an administrative office
- Studio spaces with sprung floors, pianos, high ceilings
- Classrooms (wet and dry), administrative and meeting space
- Shared production space, including shop, costume and storage, potentially in the former grocery store

These creative spaces were noted to offer potential to advance the County's relatively undeveloped cultural sector. The study indicated such spaces could be part of multiple development options at the LRVC.

### Residential Market Assessment

As part of the Relmagine Long Reach effort, Howard County Government engaged Real Property Research Group to conduct a more targeted assessment of market-supported opportunities for new housing at the LRVC. The *Opportunity Assessment* found that there is market support for new housing in the Long Reach market area. Additional findings are provided below.

### Consultant's Identification of Target Markets

- Location will be the driving force for the target market, and the LRVC is situated between two designated growth areas: Downtown Columbia and Route 1
- Housing within the LRVC should not compete for the target markets
   Downtown Columbia and Route 1 will likely attract
- Downtown Columbia will attract younger professionals and those working in Columbia seeking an urban enclave rich in amenities

- Route 1 will attract commuters seeking proximity to major highways and to Fort Meade
- LRVC housing could effectively target three groups: families, mid-career singles, and empty nesters
- Families desire lower density products, while mid-career singles seek larger two bedroom units
- Empty nesters seek upscale and oversized units. Even though active adults are a target market, housing restricted by age is not recommended for the LRVC as the restriction would limit the target market for the community

### Consultant's For Sale Recommendations

 There is market support for a for sale community in the LRVC, and the consultant recommends 100 to 125 units, specifically a stacked flat product with individual garages

### Consultant's Rental Recommendations

LRVC is a good location for a rental community

- There is an opportunity for an estimated 132 rental units within the LRVC, which would absorb half of the projected demand for units in the market area
- Garden apartments would provide the highest density and return on the property
- Townhome units would offer a lower density while targeting larger households
- Stacked flats are a new option in the rental market that could attract larger households as well as those seeking an integral garage

### Consultant's Recommended Community Amenities

- Whether rental or for sale, the consultant recommends the community offer an amenity package to create neighborhood appeal
- Recommended amenities include: a clubhouse with fitness center and playground, an outdoor grilling area and a dog park

### <u>Long Reach Village Center</u> <u>Community Plan</u>

In 2012, the Long Reach Community
Association prepared the Long Reach
Village Center Community Plan (LRVCCP).
The plan provides guidance from the
Village to the County and developers on
the Long Reach Community Association's
vision and desired planning concepts as
the village area changes over time.

Note that the Village Center boundary area, as identified in the LRVCCP, is loosely defined and extends further east than the Relmagine plan area to include the utility line right of way and open space to the east.

### **Vision for LRVC from LRVCCP:**

- Serves not only Long Reach residents but also a more global audience
- Accommodates businesses that may include usual village center mix of retail stores but also unique destination retailers



The Village Center boundary, as identified in the LRVCCP, extends further east than the Relmagine plan area

 If a mixed-use redevelopment approach is used, the commercial, residential and recreational use must be proportionately divided with the main emphasis on the commercial and recreational components

### Goals for LRVC from LRVCCP:

- Support commercial success for the village center owners and merchants
- Make the village center a destination point for shoppers
- Make the village center a vital part of the Long Reach residents' lives
- Improve the connectivity of the village center to surrounding shopping areas, and Blandair Park by improving and increasing the public walkways/pathways and bicycle paths/lanes
- Ensure that adequate public transportation sites are included in any future redevelopment plans
- Retain and enhance current assets –
   Stonehouse, the CA Art Center,
   Interfaith Center, open space

### Mix of Uses from LRVCCP

 Retail component should be the most important part of any redesign of the village center in a way that will enhance daily lives of residents of Long Reach and surrounding neighborhoods

- Housing in the village center could help attract unique businesses, increase foot traffic, and provide a vibrancy to the village center
- Community/recreational component must be included

### **Desired Components from LRVCCP**

- Provide wayfinding signage
- Provide adequate parking
- Incorporate green building standards, water conservation, and native plantings
- Retain current community uses
   (Stonehouse, CA Art Center, Interfaith
   Center, and Howard County Police
   Substation)
- Include an outdoor plaza that encourages community engagement and provides an aesthetic element
- Include space for outdoor/exterior art work displays (tying to CA Art Center's presence)
- Use open space for recreation
- Include public transportation sites
- Incorporate walkways/pathways and bicycle paths/lanes
- Include bike racks

## Guiding Principles for the 21st Century Planned Community of Columbia

Columbia Association recently established "Guiding Principles for the 21<sup>st</sup> Century Planned Community of Columbia." These principles are organized in five categories and focus on the characteristics that make Columbia Distinctive:

- 1. Diversity
- 2. Stewardship
- 3. Land Use and Design
- 4. Neighborhoods and Destinations
- Community Facilities and Services

The guiding principles provided in that document are a set of values and establish expectations for Columbia as it continues to evolve and change.

One principle under the category Neighborhoods and Destinations is specifically relevant to Long Reach Village Center's revitalization: "Village Centers. To maintain the vitality of Columbia's village centers as important local destinations and service and social hubs, village centers within highly competitive environments should be repositioned with alternatives to an anchor grocery store and with the potential addition of residential uses.

For the other village centers, incremental change should include enhancements to the mix of retail and food and beverage offerings, and the potential addition of residential uses. It is important to maintain and enhance the village centers as mixed use community focal points that provide places for people to gather and socialize as well as live, shop and access programs and services."

### **Community Conversation**

Understanding the community's preferences for revitalization has been an important part of the Relmagine Long Reach Village Center planning effort. The County held a series of meetings to gather community input.

Community participation has exceeded expectations. Over 150 community members attended the kickoff meeting in April of 2015. That meeting – and each of the subsequent meetings in the series – featured both high attendance and thoughtful discussion.

Proposals to revitalize the site should seek to include the community's preferences, to the extent possible.

### **Use Preferences**

Long Reach Village Center should include a mix of uses, with retail and commercial remaining a prominent component.

A combination of anchor uses, which could include non-retail anchors such as governmental and non-profit/institutional uses, are desired.



Participants at Relmagine Long Reach community meeting

Dining establishments are strongly preferred by the community. Stores that provide food for home preparation are also preferred, particularly to meet the everyday needs of nearby, transit-dependent residents.

Since a traditional grocer is unlikely, alternatives could include a smaller-format food store, a pharmacy, a convenience store, a farmers market or other venue offering food for home preparation.

Echoing a preference expressed by village residents in 1972, current community members prefer that arts and culture be part of the LRVC use mix.

Most community meeting participants are open to housing being added to the Village Center use mix, recognizing the foot traffic new residents would bring for retailers.

More specific examples of community use preferences are offered on the next page.

Community Preferred Uses from Five Public Meetings for Long Reach Village Center	
<u>Category</u>	Examples from Community Comments
Dining and food service	Sit-down restaurants, casual dining, takeout, coffee/tea, ethnic/specialty dining, bakery, liquor store, microbrewery, bagels
Art and culture	Art center, theater, music, entertainment, art supplies, reading room, dance, photography, arts education
Food at home	Specialty/ethnic grocery store, convenience store, farmers market, other businesses selling food to be prepared at home
Health and fitness	Recreation center, gym/fitness center, yoga, indoor/competitive pool, bike shop, dog park, kids play zone
Government and non-profit	Community center, senior center, youth center, library, police station, education, practicum (for example, restaurant practicum)
Medical	Urgent care, walk-in clinic, pharmacy, dental, optical, doctors' offices, physical therapy
Services	Daycare, salon/barber shop, dry cleaner, car wash, bank, shoe repair, tutoring and educational services, professional offices
Other retail	Specialty shops, small shops, consignment, apparel and shoes, hardware, home furnishings/décor
Housing	Broad category can include specialized housing (senior, artist) as well as non-specialized and multi-generational
Places of worship	Meeting places for congregations

### **Design Preferences**

Community members prefer a design that is more open than the current inward configuration. Redesign should make uses more visible to surrounding roadways.

Expanded connections to allow people walking and bicycling to and from the LRVC and surrounding uses are preferred.

Public gathering space is important to community members, who prefer aesthetically enhanced space with trees, landscaping, and programmed activities.

### **OBJECTIVES**

Howard County's objectives for the revitalization of the LRVC are listed below. These objectives build from community preferences, the 2012 Long Reach Village Center Community Plan, Columbia Association's Guiding Principles, and general planning principles, including those expressed in *PlanHoward 2030*, the County's General Plan. *PlanHoward 2030* supports more vibrant, connected, and multimodal village centers. Further, PlanHoward 2030 envisions that village centers which redevelop will feature more sustainable and vibrant gathering places.

Proposals to revitalize the LRVC must meet these objectives.



Existing businesses at the LRVC

### **Economic Sustainability**

- Provide opportunities for existing businesses and attract new businesses to LRVC that support the needs of the Long Reach Village and Columbia.
- Improve the visibility of the LRVC from Tamar Drive, Cloudleap Court and Foreland Garth to support business viability.
- Incorporate appropriate signage.
- Encourage the development of housing options to provide an on-site demand for goods and services.

### **Connectivity**

- Create a network of pedestrian/bicycle pathways to formally connect the LRVC with neighboring properties and existing CA pathways. This network will consist of: new pedestrian connections with crosswalks, and existing or new internal streets in new alignments.
   Streets may be public or private.
- Maximize the impact of public transit facilities by locating them within the LRVC to support commercial operations and community uses.

Ensure that LRVC is visibly and physically accessible, convenient, and comfortable. New pathways should have lighting that is scaled appropriately for users and enhanced with landscaping.



Internal drive aisle leading into LRVC

### **Community Spaces**

- Ensure that expanded or enhanced public spaces are appropriately sited to function as an integral part of development to provide public interaction and gathering.
- Require that public spaces provide landscaping and offer benches or other types of outdoor seating.
- Retain and enhance the existing institutional uses (such as Stonehouse and Columbia Art Center) and provide opportunities for new institutional uses (such as governmental, educational, and nonprofit uses) that complement the existing assets.



Landscaping in front of the Columbia Art Center

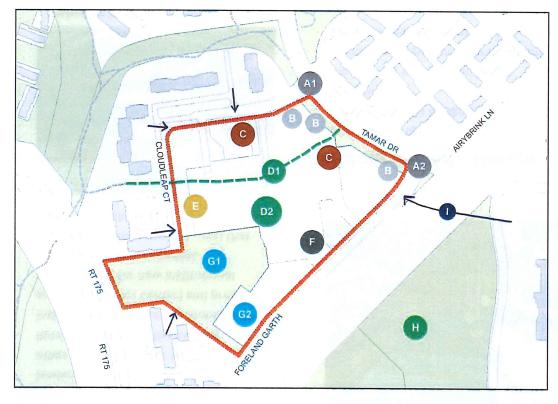


Existing building at the LRVC

### **Building and Site Design**

- Incorporate high caliber, green building and site design strategies and systems.
- Incorporate massing and height standards to appropriately transition between neighboring properties.
- Enhance the aesthetic quality of the LRVC by screening and appropriately siting parking, loading, and mechanical systems.

## CONCEPTUAL DIAGRAM



The conceptual diagram offers an illustration of how Howard County's objectives for the revitalization of the LRVC could be met. The diagram is hypothetical and does not represent an actual proposal to redevelop the LRVC.

The concept is holistic in that all parcels within the LRVC are part of the diagram, not just the parcels owned by Howard County.

A1 – Gateway feature, main entrance: an enhanced entrance to the LRVC from Tamar Drive off of Cloudleap Court that conveys a sense of arrival. Opportunities to calm traffic near LRVC gateway entrances along Tamar should be explored.



Gateway crosswalk and landscaping

A2 – Gateway feature, secondary entrance: an enhanced entrance to the LRVC from Tamar Drive off of Foreland Garth.

**B** – Corner gateway markers: features that include signage for the LRVC.



Gateway marker with signage

C – Commercial and potentially institutional uses fronting along streets: stores, shops, offices or other commercial or institutional (which could include governmental) uses which provide opportunities to fulfill the day-to-day needs of the village residents, such as food stores, specialty stores, service agencies, financial institutions, personal services, medical services, and restaurants.



Commercial uses fronting street

**D1** – Central pedestrian walkway: an accessible, primarily pedestrian-oriented promenade connecting the various village center buildings.



Pedestrian promenade

**D2** – Central community amenity space: outdoor, public, village green, plaza or square, which has both hardscape and softscape elements to include public seating features. A vertical element, potentially public art, could be part of this space.



Central community gathering space

E – Residential uses: provide an on-site demand for goods and services, thereby supporting and enhancing, but not overwhelming, other uses in the village center.



Multifamily residential uses

**F** – Surface parking: supports village center uses and is appropriately sited and screened.

**G1** – Community and/or institutional uses: these potentially could include, but are not necessarily limited to recreational, civic, governmental, or other institutional activities and may be co-located.

Columbia Association owns Stonehouse and the Columbia Art Center, and is open to proposals to replace and relocate these facilities within the plan area, provided that new facilities offer improved design, function and economic vitality of the LRVC.

**G2** – Community and/or institutional uses.

**H** – Enhanced community open space: community gardens potentially to be expanded.

I – Enhanced connectivity to surrounding properties, including Long Reach High School and other uses.

## ZONING AND LAND USE

### **New Town Zoning**

The LRVC is within the New Town (NT) Zoning District, a zone unique to Columbia that comprises over 14,000 acres. At the zoning district level, New Town allows for a broad range of land uses and sets requirements in terms of open space and housing density. The Howard County Zoning Regulations define a Village Center within this zone, as previously described.


Development within the New Town zone requires four major steps: 1) Preliminary Development Plan, 2) Comprehensive Sketch Plan, 3) Final Development Plan, and 4) Site Development Plan. As a developed site, these four major steps have already been completed for LRVC.

The Preliminary Development Plan (PDP) maps the general location of land uses, major roads and major public facilities. There is one PDP for all of New Town that was originally approved in 1965.

The Comprehensive Sketch Plan (CSP) covers a portion of the NT District and establishes specific location and acreage of land use areas, number and type of dwelling units, and specific location of roads, open space, schools and other public or community uses. It also includes criteria that in most other areas of the County would be set by the Zoning Regulations, such as: permitted uses, minimum lot sizes, parking requirements, setbacks, building heights, and other development regulations.

The Final Development Plan (FDP), the third major step, provides exact boundary descriptions and acreage for land use areas shown on the Comprehensive Sketch Plan and includes the detailed criteria approved with the Comprehensive Sketch Plan. The FDP is the permanent record of land use controls for NT properties.

A **Site Development Plan** (SDP) is the final step before construction, and shows how the site will be developed in terms of grading, utilities, buildings, driveways, parking areas, landscaping, and other details.



Office space at the LRVC

Only the original petitioner may propose changes to the approved PDP, CSP, and FDP for the LRVC – unless the Village Center Redevelopment Process is used.

The NT Zoning District contains a specific definition for a NT Village Center, provided on the following page.

### Definition of a New Town Village Center (Howard County Zoning Regulations, §103):

Village Center, New Town: A Mixed-Use Development in the New Town District which is in a location designated on the New Town Preliminary Development Plan as a "Village Center", which is designed to be a community focal point and gathering place for the surrounding village neighborhoods by including the following items:

- 1. An outdoor, public, village green, plaza or square, which has both hardscape and softscape elements. This public space shall be designed to function as an accessible, primarily pedestrian-oriented promenade connecting the various village center buildings and shall include public seating features;
- 2. Stores, shops, offices or other commercial uses which provide opportunities to fulfill the day-to-day needs of the village residents, such as food stores, specialty stores, service agencies, financial institutions, personal services, medical services, and restaurants;
- 3. Space for community uses and/or institutional uses; and
- 4. Residential uses, to the extent appropriate to support and enhance, but not overwhelm, other uses in the village center.



Plaza feature in front of Stonehouse

### Village Center Redevelopment Process

In 2009, the Howard County Council amended the Zoning Regulations to allow the owner of any portion of a Village Center to propose changes to an approved PDP, CSP, or FDP.

The amended regulations allow the petitioner to propose any use or density allowed by the Zoning Regulations (excluding heavy manufacturing and mobile homes). The petitioner's proposal shall comply with Zoning Regulations pertaining to the NT District's maximum overall residential density of 2.5 dwelling units per acre and the overall NT District use mix chart.

The amended regulations established a process with three major steps: 1) Village Center Community Planning Process; 2) Zoning Process to Amend Preliminary Development Plan (PDP); and 3) Land Development Review Process.

The Community Planning Process involves updating of the Village Center Community Plan through the Village Board (if necessary), a Village Center Concept Planning Workshop, two pre-submission community meetings, and presentation of a concept plan and proposed Village Center design guidelines to Howard County's Design Advisory Panel (DAP).

Next, the **Zoning Process** includes several milestones: the formal petition by the property owner to the Department of Planning and Zoning to amend the PDP, a community response statement from the Village Board, review by Planning Board, and issuance of a decision and order by the Zoning Board.

If the petition to amend the PDP is approved through the Zoning Process, then the petitioner proceeds to the Land Development Review Process. During this step, the petitioner submits plans to the Department of Planning and Zoning, which are then evaluated through a multi-step process that includes review by Design Advisory Panel and Planning Board.

### Definitions: Village Center Redevelopment (Howard County Zoning Regulations, §103)

### Major Village Center Redevelopment

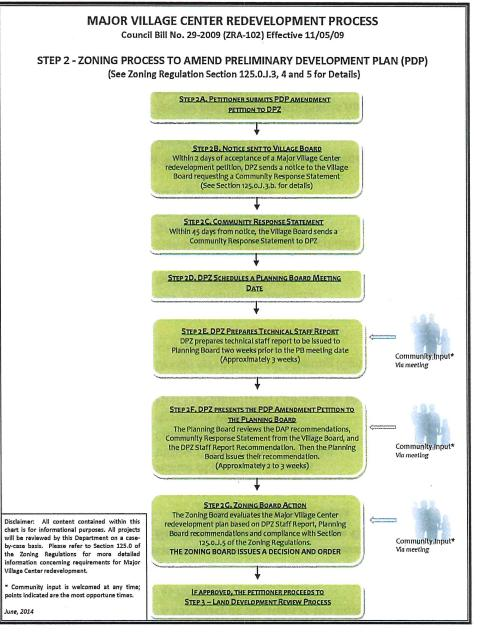
A redevelopment of a New Town Village Center that includes any proposal to add residential uses, or to make a change in the permitted land use categories set forth in the chart contained in Section 125.0.A.8 of the Zoning Regulations, within the boundaries of a New Town Village Center, for which an amendment to the New Town Preliminary Development Plan is required in accordance with Section 125.0.J. (see Errata at end of Section 125.0)

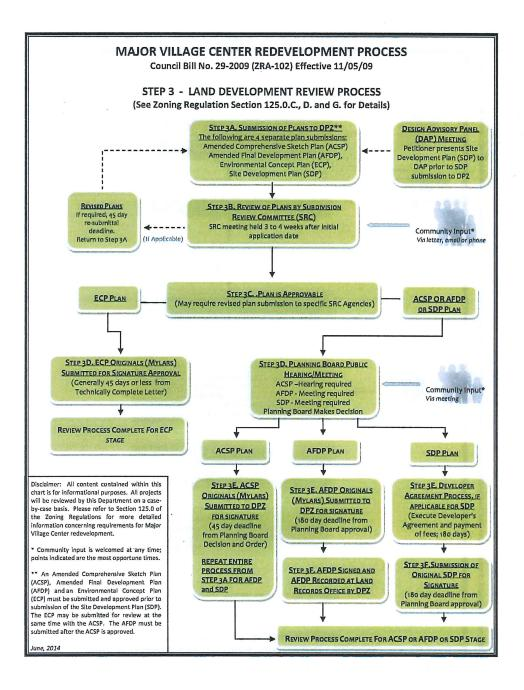
### Minor Village Center Redevelopment

A redevelopment of a New Town Village Center which is not a Major Village Center Redevelopment, in accordance with Section 125.0.K. and which requires approval in accordance with Sections 125.0.C. & D, 125.0.F., or 125.0.G. (see Errata at end of Section 125.0) as appropriate.

The Department of Planning and Zoning has developed a three-part flow chart illustrating the steps in the Major Village Center Redevelopment process. This flow chart is presented on the following pages.

#### MAJOR VILLAGE CENTER REDEVELOPMENT PROCESS Council Bill No. 29-2009 (ZRA-102) Effective 11/5/09 STEP 1 - VILLAGE CENTER COMMUNITY PLANNING PROCESS (See Zoning Regulation Section 125.0.J.2 for Details) STEP 1A. NOTICE OF INTENT (NOI) TO DEVELOP Petitioner delivers NOI to applicable Village Board and DPZ (At least 60 days prior to first pre-submission community meeting) STEP 1B. VILLAGE CENTER COMMUNITY PLAN Village Board may create or update VCCP (See Zoning Regulation Section 125.0.J.2.b for details) (Within 60 days of receiving NOI) STEP 1C. VILLAGE CENTER CONCEPT PLANNING WORKSHOP The Petitioner shall initiate and participate in a Village Center Concept Planning Workshop. (See Zoning Regulations Section 125.0.J.2.c. for details) Community Input\* (At least 1 week from NOI and at least 30 days before first Via meeting pre-submission community meeting) STEP 1D. RESULTS OF WORKSHOP The petitioner creates a Concept Plan and the Village Board creates or updates the Village Center Community Plan STEP 1E. FIRST PRE-SUBMISSION COMMUNITY MEETING (See Zoning Regulations Section 125.0.J.3 for details) Community Input\* STEP 1F. SECOND PRE-SUBMISSION COMMUNITY MEETING (To be held at least 30 days after the first pre-submission community meeting) Community Input Via meeting Disclaimer: All content contained within this chart is for informational purposes, All STEP 1G. DESIGN ADVISORY PANEL (DAP) MEETING projects will be reviewed by this Department Petitioner presents concept plan and design on a case-by-case basis. Please refer to guidelines to DAP Section 125.0 of the Zoning Regulations for more detailed information concerning (To be held prior to PDP amendment submission Community Input\* requirements for Major Village Center to DPZ) Via written comments redevelopment. Community input is welcomed at any time: points indicated are the most opportune times June, 2014





A summary of the steps in the flow chart is as follows:

### Key Steps in the Major Village Center Redevelopment Process

### **Step 1: Community Planning Process**

- ✓ Notice of Intent to Develop
- ✓ Village Center Community Plan
- ✓ Concept Planning Workshop
- Results of Workshop
- ✓ First Pre-Submission Community Meeting
- ✓ Second Pre-Submission Community Meeting
- Design Advisory Panel Meeting (Concept Plan and Design Guidelines)

### **Step 2: Zoning Process to Amend PDP**

- ✓ PDP Amendment Submission
- ✓ Notice to Village Board
- ✓ Community Response
- ✓ Planning Board Meeting Scheduled
- ✓ DPZ Technical Staff Report
- ✓ Planning Board Public Hearing
- ✓ Zoning Board Action

### **Step 3: Land Development Review Process**

- √ Design Advisory Panel
- ✓ Submission of Plans to DPZ
- ✓ Review and Revision until Plan is Approvable
- ✓ Planning Board Public Hearing

19

### <u>Wilde Lake Village Center</u> <u>Redevelopment</u>

If the Village Center Redevelopment option is pursued for the LRVC, there is a precedent for such redevelopment: Wilde Lake Village Center.

The development program for Wilde Lake includes the addition of residential uses along with a pharmacy, alternative grocer, retail stores and office space. The project's developer has emphasized the importance of residential uses to making the project viable.

As part of the planning process to redevelop Wilde Lake, the developer prepared design standards the project would follow: Wilde Lake Design Criteria. A similar set of design standards would need to be developed if redevelopment is pursued at the LRVC.

Additional redevelopment precedents outside of Howard County are provided in Appendix B.



Excerpted images from the Wilde Lake Design Guidelines and Concept Plan

## Development Standards and Land Use

The Final Development Plan (FDP) for LRVC (FDP 106-A) provides criteria for development. In addition to covering the parcels within the Relmagine Long Reach Village Center plan area (the commercial and open space areas) this FDP also covers an apartment area (Timbers Apartments) and the Foreland Garth roadway. A future owner of a portion of the Village Center may petition to change current criteria in the FDP through the Village Center Redevelopment Process.

These current criteria include, but are not limited to:

- Building Heights height limits are not imposed upon structures constructed within the commercial nor open space areas.
- Lot Coverage coverage
   requirements are not imposed on
   the commercial area. No more
   than ten percent (10%) of the land
   devoted to open space shall be
   covered by buildings or major
   structures.



Parking lot in front of the vacant grocery space

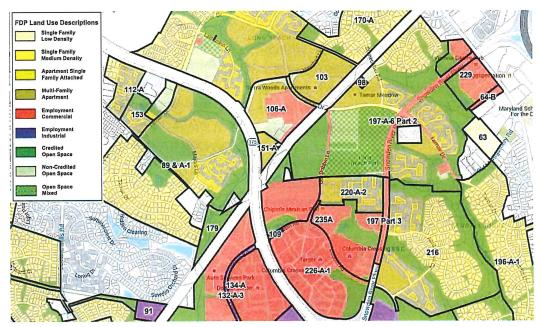
- Setbacks Structures within commercial and open space areas shall not be located within thirty (30) feet of the right-of-way of any public street, road, or highway. Structures in open space areas also shall not be located within twenty-five (25) feet of any property line.
- Parking Five (5) parking spaces shall be provided for each 1,000 square feet of net leasable retail area, and one (1) parking space shall be provided for each two (2) employees or tenants occupying office space. Parking requirements for open space structures are set by the Planning Board at the site development plan stage.

- Permitted Uses, Commercial Area

   the commercial area of the

   Village Center may include all uses permitted in Howard County commercial districts or commercial land use zones

   (including, but not limited to, those permitted in the B-1, B-2, and S-C zones).
- Permitted Uses, Open Spaces –
  Lots 5 & 6 (currently owned by
  Celebration Church) to be used for
  all open space land uses,
  including, but not limited to, the
  operation of religious facilities and
  all uses incidental thereto.



Currently recorded land uses and FDP boundaries for Long Reach and vicinity

Permitted Uses, Open Spaces Lot 3 (currently owned by
Columbia Association) to be used
for all open space land uses,
including, but not limited to,
swimming pool, library,
community hall, teen center,
presentation and performance of
outdoor community activities, and
an arts and crafts center.

### **Future Land Use**

In order to facilitate a revitalized LRVC, and consistent with the objectives identified in this plan, future land use options may include residential uses in addition to the commercial and open space uses currently permitted by the FDP.

Changes to the current land use and development standards – including the addition of housing – would require use of the Village Center Redevelopment Process.

Further, changes must comply with covenants applicable to the property. The Long Reach Community Association provides information on covenants and associated architectural review.

# TECHNIQUES TO ACHIEVE PLAN OBJECTIVES

In accordance with the Howard County Urban Renewal Law (§13.11), Howard County may undertake a variety of activities in an urban renewal area. These techniques may be used in any combination or part thereof.

### **Land Disposition**

The County will offer the property it has acquired for disposition. According to the Urban Renewal Law, Howard County may dispose of "any property acquired in the urban renewal area (including sale, leasing or retention by the County itself) at its fair value for uses in accordance with the Urban Renewal Plan" (§13.1102). A public-private partnership could be part of a strategy to dispose of County-owned land.

The County will issue a Request for Proposals (RFP) to dispose of the property.

The RFP may include, but is not necessarily limited to, the following items:

- Property description
- Market Overview
- Zoning Overview
- RFP Process
- Timeline
- Submission Information

The County will seek to attract as many proposals as possible. An RFP committee will be established that will include representation from community members.

### **Financing and Funding Strategies**

As identified in the Urban Renewal Law, Howard County may issue general obligation bonds or revenue bonds to finance activities in the plan area. The County may also pursue grant and other funding programs offered by the State of Maryland or federal government, including tax increment financing.

A public-private partnership could be part of a financing and funding strategy to facilitate revitalization of the LRVC.



Tenant directory board in the LRVC

### **Acquisition/Consolidation**

Howard County acquired portions of plan area property in 2014 and 2015. Howard County encourages a master redeveloper to acquire additional properties within the 19.1-acre urban renewal area to achieve a more holistic redevelopment.

### Existing Buildings and Improvements

Howard County does not plan to rehabilitate existing buildings and improvements.

#### Demolition and Removal of Buildings and Improvements

The County prefers demolition of the buildings and improvements the County acquired in 2014 and 2015. Demolition is preferred to remove obsolete buildings.

### Development and Redevelopment

The County prefers redevelopment of buildings and improvements as a Village Center, which is required to include commercial space, public space, and space for community and/or institutional uses. Residential space is optional.

### Improvement of Site and/or Buildings

New streets, utilities, public spaces and other improvements may be required to meet this plan's objectives.

### Relocation and Retention of Existing Businesses

Existing businesses may be relocated or retained as part of a development or redevelopment project.

#### Techniques and Actions to Achieve Plan Objectives

Technique	Actions*	Required	Preferred	Optional	Not Required
Land Disposition	Issue request for proposals	X			
	Evaluate proposals and select preferred proposal that meets the County's objectives for revitalization	X			
	Sell county property to developer		arily repriese		
	Enter public private partnership agreement			Χ	
Finan <mark>cing and</mark> Funding	Issue general obligation or revenue bonds to finance activities			Χ	
	Pursue state and federal grant/funding programs			Χ	
	Define financing and funding roles through public private partnership			netr X	
Acquisition/ Consolidation	Acquire additional properties in 19.1-acre urban renewal area		X		
Existing Buildings/ Improvements	Rehabilitation of existing buildings and improvements				X
Demolition	Demolition of buildings and improvements		X		
Development/ Redevelopment	Redevelopment of buildings and improvements as a Village Center		X		
	Commercial space	X			
	Public space	X			
	Space for community and/or institutional uses	Χ			
	Residential space		X		
Improvement of New streets, utilities, public spaces and other improvements			X		
Existing Relocation or retention of existing Businesses businesses				X	

<sup>\*</sup>Actions could pertain to the County, Master Developer, or other entities

# APPENDIX A – PRELIMINARY CONCEPT PLANS

Howard County engaged the design firm Morris & Ritchie Associates, Inc. (MRA) to develop a set of concepts for a redesigned LRVC.

These concepts were used as part of the community planning effort to generate community discussion. The concepts do not represent preferred options for LRVC, nor are they by any means the only options for LRVC.

#### **Existing Conditions**

In order to prepare the concept palette, MRA reviewed the LRVC's existing conditions in order to identify both assets and challenges that new designs should consider. A range of existing site and building conditions were assessed. MRA's conclusions are listed by category: connectivity, building mass, utilities, outdoor spaces and topography.

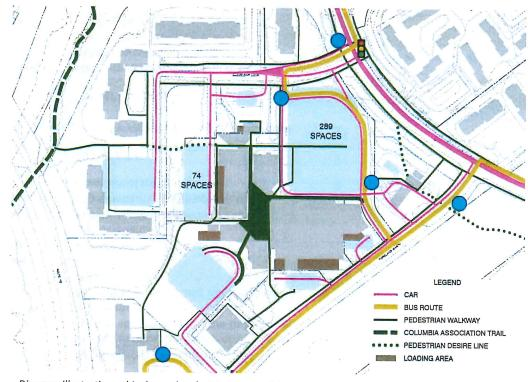


Diagram illustrating vehicular and pedestrian connectivity

#### Connectivity -

- Vehicular access points to the site are from the sides, not the front
- Vehicular circulation is disconnected front to back
- Loading areas detract from views along edges

e Existing walkways do not necessarily represent the most direct routes to and from the village center to surrounding uses

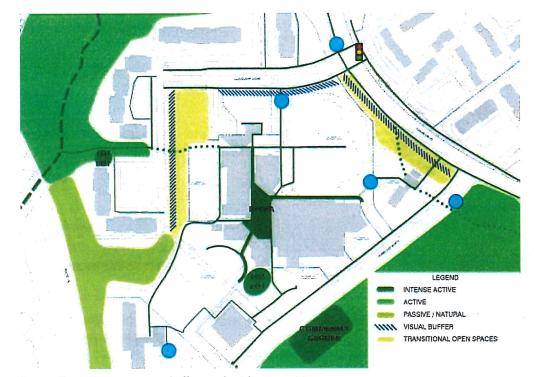


Diagram illustrating open space, buffers, and outdoor amenities

#### **Outdoor Spaces**

- Existing amenities within plan area include plaza and tot lot
- Community garden is an asset located within BGE right of way adjacent to plan area

#### **Building Mass**

- Several adjacent uses front onto the Village Center
- The building configuration contains an internal pedestrian focus

#### Utilities

- Site is fully serviced by sewer, water and storm drains
- Redevelopment of the site will trigger environmental site design requirements

#### Topography

- Several areas of the site have significant grade changes
- There are areas where grade changes between the site and neighboring sites

#### **Four Concept Plans**

Taking into account existing strengths and weaknesses, and considering community preferences, MRA prepared four concepts for community discussion.

These concepts feature different anchor uses (inspired by community preferences) and different redevelopment scopes. Proposals to revitalize the LRVC are not constrained to these concepts.

Each concept is presented on the following pages.

#### <u>Concept #1: Art - Low</u> <u>Redevelopment Scope</u>

This concept included the following features:

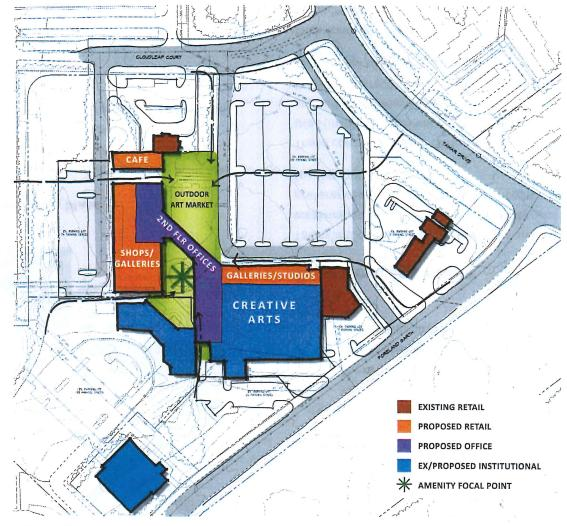
Anchor Use: retrofit for creative arts. Working artist facilities for: back-of-house production, teaching, selling, storing, etc.

Other Uses: renovated retail and offices. Ground level shops and galleries. Offices and walk-through working studios on second floor.

**Form**: repurpose most buildings, and remove front retail. Increase visibility, sense of safety, and open space.

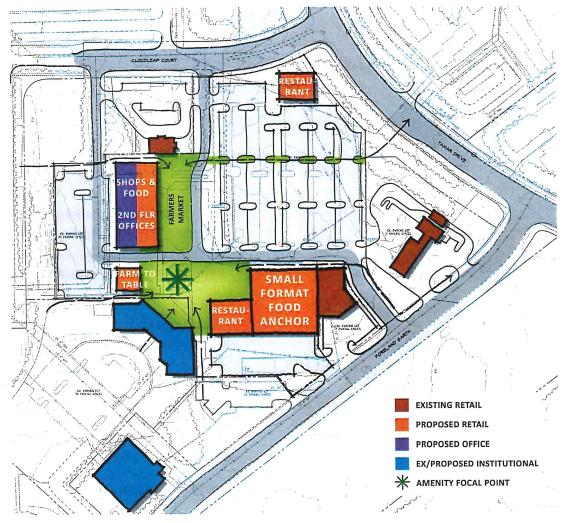
**Public Gathering Space**: activate open space. Outdoor performance area. Art markets/festivals.

#### Concept for Illustrative Purposes Only; Not a Proposal for Redevelopment



Concept #1: Art - Low Redevelopment Scope

#### Concept for Illustrative Purposes Only; Not a Proposal for Redevelopment



Concept #2: Art – Main Street Form/High Redevelopment Scope

# Concept #2: Art -Main Street Form/High Redevelopment Scope

This concept included the following features:

Anchor Use: new creative arts building. Working artist facilities for: back-of-house production, teaching, selling, storing, etc.

**Other Uses**: residential over retail. Food, shops and gallery space. Artist housing, interior amenity.

**Form:** strong view focused on existing arts center.

**Public Gathering Space**: large art-focused, programmed open space. Interactive art plaza or outdoor performance venue. Mix of hardscape and softscape.

#### <u>Concept #3: Food – Moderate</u> <u>Redevelopment Scope</u>

This concept included the following features:

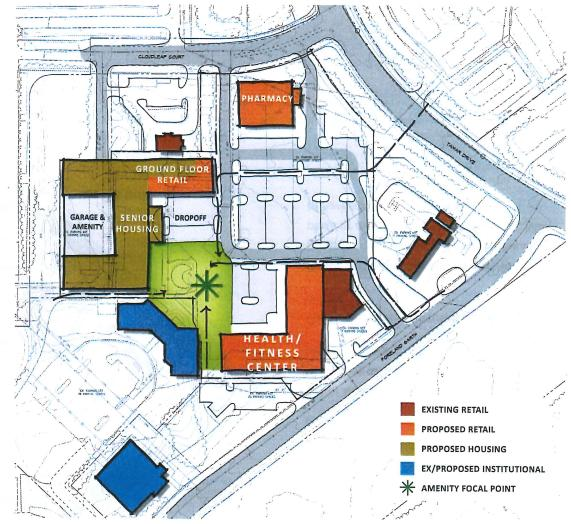
Anchor Use: small-format food anchor.

Other Uses: renovated retail and offices. Ground-level shops and food establishments with outdoor seating. Offices on second floor. Farm-to-table restaurants.

**Form**: remove front retail building and office above. Increase visibility, sense of safety, and open space.

**Public Gathering Space:** programmed open space. Host farmers' market on weekends. Urban farming/raised beds with bio-intensive gardening.

#### Concept for Illustrative Purposes Only; Not a Proposal for Redevelopment



Concept #3: Food – Moderate Redevelopment Scope

#### Concept for Illustrative Purposes Only; Not a Proposal for Redevelopment



Concept #4: Health and Fitness – High Redevelopment Scope

# Concept #4: Health and Fitness - High Redevelopment Scope

This concept included the following features:

Anchor Use: health and fitness center.

Dance studios, outdoor yoga, tai chi,
pilates cardio classes, weightlifting,
physical therapy, medical office space, etc.

Other Uses: senior housing, ground floor retail (hair salon, dry cleaners, bike shop, food store, take-out, etc.). Corner pharmacy: additional retail with good visibility, drive-thru availability.

**Form**: structured parking, drop off, and amenity space for residential uses.

**Public Gathering Space**: large open space in front of Arts Center.

## APPENDIX B - PRECEDENTS

The Long Reach Village Center is in a unique situation, as a planned community village center that experienced decline and disinvestment before being purchased by a governmental jurisdiction.

There is no single precedent for the redevelopment and/or reuse of another center in a perfectly similar situation.

Instead, several examples are profiled that speak to the range of techniques jurisdictions may take to facilitate revitalization, including:

- Government acquisition and request for proposal process (Lake Anne Village Center, Excelsior & Grand);
- Government anchor (Shirlington Urban Village); and
- Infrastructure investment (Merrifield Mosaic District, Shirlington, Excelsior & Grand).













Clockwise from top: Mosaic District, Merrifield, VA; Shirlington Urban Village, Shirlington, VA; Excelsior & Grand, St. Louis Park, MN; Shirlington Urban Village, Shirlington, VA; Lake Anne Village Center, Reston, VA; and Mosaic District, Merrifield, VA.





Lake Anne perspective, site plan and rendering of planned redevelopment

#### LAKE ANNE VILLAGE CENTER

#### Reston, Virginia

**Government Involvement:** In 2006 Fairfax County purchased a 181-unit apartment complex known as the Crescent Property for the purpose of preserving affordable housing. Built in 1964, the development consists of five garden-style 3-story apartment buildings and sits adjacent to the Lake Anne Historic District, Reston's first village center.

The purchase of the property followed an economic analysis of revitalization concepts for the LAVC and was followed by a public engagement process and comprehensive plan amendment. An RFP was released in 2012 and a redevelopment contract was awarded to Republic Land Development (Lake Anne Development Partners) in 2013. The Fairfax County Board of Supervisors adopted the LADP's redevelopment application in March 2015.

**Year**: Construction on Phase 1 is expected to begin mid-2015. The entire redevelopment is expected to take 10 to 12 years and is divided into 5 phases.

**Cost**: Total project costs are estimated at \$500 million. Lake Anne Development Partners was created for varying parts of the program. Republic Land Development is the master developer. Renaissance Centro is the lead developer of the market-rate residential units. Community Preservation and Development Corporation is the lead developer for the affordable/workforce housing.

**Development program:** 16.5 acre Crescent Property is located in the northeast portion of the LAVC. 1,037 new mixed-income residential units in a range of housing types, 111,471 sf of net new retail including a 15,800 sf boutique grocery, 82,454 sf of net new office space, amphitheater, expanded plaza with community space and multiple public parks.





Public space, theater, and residential uses in Shirlington Urban Village

#### **SHIRLINGTON URBAN VILLAGE**

#### Arlington, Virginia

Government Involvement: Arlington County issued bonds to build a county-owned performing arts theater-library complex on the site of an abandoned big box store and parking lot. Project was positioned as an economic catalyst for private redevelopment. Arlington County and Federal Realty Trust entered into a public-private partnership in which the County ensured a project anchor, created viable lots, covered infrastructure expense, and funded parking. The County also front loaded the site's anchor (the theater-library complex) ahead of the privately constructed residential and retail uses.

A community visioning process led to a Phased Development Site Plan (PDSP) and associated guidelines. The PDSP established 1 million sq. ft. of mixed-uses, densities, building heights, parking locations, transportation facilities, utilities, and community facilities for the entire area – in conceptual form. Arlington County did not purchase nor dispose of property in the Village.

Year: County building opened in 2007. Developer purchased the property in 1996.

**Cost**: Developer Federal Realty Investment Trust invested \$100 million in the private expansion. Public-private partnership for theater space: \$5.5 million county investment for building core and shell, and \$12 million investment by Signature Theater for interior build out. The County leveraged its investment at a ratio of roughly twenty-five to one (\$1 of county funds/\$24 private funds). Project success ultimately reduced the ratio to \$1/\$42.

**Development program**: 25 acre redevelopment of former grocery-anchored shopping center. New uses include: ~200,000 sq. ft. of shops and restaurants, Signature Theater, public library, 400 dwelling units, a ~150 room hotel and ~480,000 sq. ft. of office space. Retail uses include a Harris Teeter grocery store.





Mosaic District public space, townhomes, and site plan

#### **MERRIFIELD MOSAIC DISTRICT**

#### Merrifield, Virginia

**Government Involvement:** Fairfax County developed a comprehensive revitalization plan for the area over several years and with citizen input. The County created a Community Development Authority to fund roads, parks and a portion of parking garage. The County did not directly purchase nor dispose of land within the Merrifield-Mosaic District. Fairfax County was however a partner in development of a one-acre park at the district's center.

**Year:** first phase completed 2012. Second phase completed in 2015. Developer initially acquired in 2006.

**Cost**: total project cost was ~\$540 million. Fairfax County invested \$65 million (12% of project cost), which was funded by Community Development Authority revenue bonds (secured by special assessment tax increment financing revenues).

**Development program:** former 31-acre aging movie theater and commercial site redeveloped into 1.8 million sq. ft. of new space, including: 520,000 sq. ft. of retail and restaurant space, a ~150-room hotel, an 8-screen art house movie theater, 138 townhomes, 782 apartments, a one-acre park, and ~170,000 sq. ft. of office space. The one-acre park features outdoor movies, an evening concert series, and yoga in the park.





Roundabout, mixed-use development, and concept plan for Excelsior & Grand

#### **EXCELSIOR & GRAND**

#### St. Louis Park, Minnesota

**Government Involvement**: City purchased multiple properties in a blighted, auto-oriented commercial area along Excelsior Boulevard. The uses within the blighted buildings included bars, pawn shops, and other uses not popular with the community.

The City undertook a series of community charrettes to sketch plans for the area, which the City deemed "Park Commons East." Charrettes were informed by market studies to make sure designs were economically viable.

City drafted a new mixed-use zoning code to allow vertical mixed-use parking and diagonal on-street parking. Following an RFP process, the City disposed of the properties to a developer.

**Year**: all project phases completed in 2007. City's planning began in 1995. Ground breaking was held in 2001, with multiple phases of work through 2007.

**Cost**: total project cost was \$150 million. In order to finance the project, private investment (80% or \$120 million) was supported by public sources (20% or \$30 million). Public sources included state funding to demolish existing structures, and City funds to assemble 36 original properties via tax increment financing district.

**Development program:** 16 acres former blighted commercial uses redeveloped into mix of ~90,000 sq. ft. of retail and ~650 residential uses around a town green. Includes public art displays.



Subject:

Recommendation by the Long Reach Village Center Disposition and Redevelopment

**Evaluation Committee** 

To:

Allan H. Kittleman, County Executive

From:

Amy Gowan, Deputy Director, Department of Planning and Zoning

Chairman, Long Reach Village Center Disposition and Redevelopment Evaluation

Committee

Nina Basu, Committee Member, Long Reach Community Association Board Chair Janet Evans, Committee Member, Columbia Association Board Member (Long Reach)

David Tohn, Committee Member, Business Owner

Holger Serrano, Committee Member, Department of Public Works

Kent Sheubrooks, Committee Member, Department of Planning and Zoning

Jahantab Siddiqui, Committee Member, County Administration

Date:

April 21, 2017

#### **Executive Summary:**

#### Technical Proposal (evaluation criteria weight 70%)

The Long Reach Village Center (LRVC) Evaluation Committee unanimously recommends the development plan submitted by the Orchard Development Team as its preferred plan for the redevelopment of the LRVC. Notably, the Orchard Development Team plan was the highest rated proposal, by a substantial margin, for each of the committee members. The LRVC Evaluation Committee determined that the proposed development plan best addresses community concerns for a revitalized Village Center, meets the goals and objectives of the Reimagine Long Reach Plan, corresponds to the goals of the 2012 Long Reach Community Association Village Center Master Plan, and outlines a plan that integrates the Urban Renewal Area.

The redevelopment plan proposes a Village Green, a community space with a pavilion; approximately 75,000 SF of retail space, medical office space and food incubator space; a vertical garden; structured and surface parking for approximately 960 parking spaces; 132 units of market-rate multi-family housing; 120 units of senior multi-family housing and 52 for-sale townhomes. The development plan integrates the current deli parcel (Deli Town) and liquor store parcel (Richburn Liquors) into the redevelopment of the Village Center, creating an integrated plan for the entire area. The development plan addresses the County's objectives for the revitalization of the Urban Renewal Area as described in the proposed Reimagine Long Reach Village Center plan. The proposal describes how the redevelopment will create long-term economic sustainability, enhanced connectivity between the Village Center and the rest of the Village, provide attractive community gathering spaces, and illustrate innovative building and site design.

Orchard Development is an experienced and active commercial real estate developer with extensive experience in Howard County in general and Columbia in particular. They are headquartered in Ellicott City, Maryland. Orchard Development has assembled a team to include Design Collective (Planning,

Long Reach Village Center Disposition and Redevelopment Evaluation Committee Recommendation

Design and Architecture) and Williamsburg Homes (Townhome Builders), among others, which are experienced in completing successful projects in Howard County or similar projects in other locations. A table listing the partners is included at the end of this memo. The team includes experienced members with a dynamic viewpoint who are focused on delivering a redevelopment plan that implements energy sustainability and encourages innovation and entrepreneurship in the community.

The Orchard Development Team is prepared to close on the property within four weeks of the completion of a 90-day due diligence period. Their projected closing date is in Q1 of 2018 or sooner. Concurrently with the due diligence period, Orchard Development may initiate Phase I of the Major Village Center Redevelopment Process; closing shall occur prior to initiation of Phase II of the Major Village Center Redevelopment Orchard Development will maintain the Village Center and take steps to ensure it remains an active and safe property while the development team takes its plan through the Major Village Center Redevelopment process and prior to demolition of the existing buildings. The Development Team expects to deliver its first use for the property by Q2 of 2020.

#### Price Proposal (evaluation criteria weight 30%)

Chartwell Enterprises and County staff evaluated the price proposal. Three members of the Evaluation Committee also reviewed the price proposal.

Orchard Development offers a purchase price of \$2.5 M to be paid prior to Phase II of the Major Village Center Redevelopment Process and will assume responsibility and risk to obtain entitlements. Notably, the purchase price proposed by the Orchard Development Team was either higher than or within 5% of all other proposed purchase prices for closing prior to entitlements. The development team will be financially and operationally responsible for the maintenance and day-to-day operations of the Village Center as the team completes the Major Village Center Redevelopment Process. The development team will also demolish the existing vertical improvements and prepare the site for redevelopment.

#### Background:

Howard County purchased 7.71 acres within the LRVC in 2014 and 2015 under the County's Urban Renewal Law for the purpose of revitalizing the property. Notably, the County purchase of the LRVC came after significant concern about the condition of the LRVC under prior ownership. The County began the process of determining Village Center redevelopment with the passage of CB29-2009 in 2009, outlining a process for Village Center redevelopment and creating the opportunity for Village Boards to create and file master plans. The Long Reach Village Board, aided by a panel of citizen volunteers, created a Village Center Master Plan that was approved by the Community and filed with the Department of Planning and Zoning in 2012. After completing the purchase of the property in 2015, the County conducted five community meetings in 2015 to engage the community and to obtain community feedback to assist in the completion of a proposed Reimagine Long Reach Village Center Plan. The plan documents the County's objectives for revitalization of the LRVC, potential land uses, and potential techniques the County may use to facilitate revitalization. One technique the plan contemplates is the County disposing of the property through a competitive developer solicitation process (Request for Proposals).

In accordance with the Reimagine plan, the County issued a Request for Proposals (RFP) in December, 2016. The RFP was: marketed directly to more than 150 developers and other potentially interested

Long Reach Village Center Disposition and Redevelopment Evaluation Committee Recommendation

parties; listed on CoStar, a commercial real estate marketing provider with broad reach; and posted on the County website. The County held an industry day on January 10, 2017, inviting interested parties to the LRVC for a presentation regarding the property and its potential redevelopment.

The County formed a seven-member evaluation committee including three community members (a Village Board member selected by the Long Reach Village Board, a Long Reach business owner selected by the County Administration, and a Village Board member and Columbia Association representative selected by Councilman Calvin Ball). Four County representatives served on the committee, including one representative from County Administration, two representatives from the Department of Planning and Zoning, and one representative from the Department of Public Works.

Four proposals were submitted from development teams by the RFP due date. The evaluation committee reviewed and evaluated these four proposals. Three proposals were selected for interviews and one proposal was determined unresponsive, as it did not adequately address the RFP requirements.

The initial interviews with three firms focused on the technical criteria, which included proposed development plans, development experience of each team, and timelines for development. Following the interviews, the evaluation committee selected the two development teams whose proposed uses best aligned with the preferred uses outlined in the draft ReImagine Long Reach Village Center Plan. The committee determined that these two proposals were economically viable, sustainable, and compatible with the Village and its location.

Following the initial interviews, three members of the evaluation committee met with two finalist development teams to discuss each price proposal and when the property would be conveyed under each plan. Notably, each development team initially proposed that the property transfer from the County to the developer only after obtaining entitlements through the Major Village Center Redevelopment Process. However, the County preferred to convey the property following the due diligence period and prior to Phase II of the Major Village Center Redevelopment Process. The County specifically prioritized reducing its operational expense as the current owner of the property, as well as increasing tax revenue by conveying the property and placing an incentive on the development team to efficiently, and deliberately, move through the Major Village Center process and begin redevelopment. Typically, developers prefer to close when their plan has been approved to mitigate risk and to avoid operation and maintenance expenses of a property during the completion of the entitlement process, and to reduce financial risk. The timing of a closing was a main discussion point during this meeting and resulted in a decrease in purchase price from the initial offer.

A Best and Final Offer (BAFO) request was issued to the two finalist teams, including the Orchard Development Team, asking the teams to confirm their ability to close within four weeks of the end of the due diligence period and prior to Phase II of the Major Village Center Redevelopment process.

The Evaluation Committee reviewed the BAFO responses and selected the Orchard Development Team as the preferred plan.

#### **Evaluation Committee Recommendation to the County Executive:**

Long Reach Village Center Disposition and Redevelopment Evaluation Committee Recommendation

The evaluation committee performed the following steps in its evaluation process:

- 1. Reviewed and evaluated the developer proposals
- 2. Met internally to discuss the proposals and the members' ratings of each of the proposal criteria
- 3. Provided clarification questions to the developers who were short-listed
- 4. Interviewed the developers to evaluate the technical proposal and selected two developers
- 5. Met with the two developers to discuss the price proposal and timing of the closing\*
- 6. Requested a best and final offer (BAFO) from the developers
- 7. Reviewed the BAFO and selected the preferred plan

The Evaluation Committee unanimously recommends the redevelopment plan of the Orchard Development Team as the preferred plan. The Orchard Development Team plan meets the needs and requirements of the Reimagine Long Reach Village Center Plan created in consultation with residents through numerous community meetings. In addition, the Orchard Development Team plan strongly comports with the 2012 Village Center Master Plan. The community requested the following four elements (1) an outdoor public village green, plaza, or square, (2) stores, shops, offices, or other commercial uses, (3) space for community uses and/or institutional uses, and (4) residential use that supports and enhances other uses in the village center. The Orchard Development Team plan includes all four elements in the master plan. Further, the Orchard Development Team plan includes and addresses the community suggestions and concerns brought forth in the 2015-2016 Reimagine Long Reach meetings. Finally, the Orchard Development Team plan is LEED Platinum rated, a positive net-energy development, perhaps the first in the State of Maryland.

**Table 1: Orchard Development Team** 


Master Developer	Orchard Development Corporation	
Planning, Design & Architecture	Design Collective, Inc.	
Civil Engineering & Surveying	Gutschick Little & Weber	
General Contractor	Whiting-Turner Contracting Co.	
Retail/Comm. Leasing & Property Mgmt.	Mackenzie Companies	
Energy Sustainability & Innovation	Jason Jannati, Urban Ingenuity & BithEnergy, Inc.	
Townhome Builder	Williamsburg Homes	
Senior Living Enhanced Services	Vantage House Senior Living Comm.	
Food Incubator & Workforce Training	The Arc of Howard County	
	Howard Community College	
	Power52	
Vertical Garden	Vertical Harvest	
Lender Partner	Howard Bank	
Lender Bank	BB&T	
Lender Bank	AGM Financial Services	
Equity Financing	Greysteel	

<sup>\*</sup>three members of the evaluation committee met with the developers

### Long Reach Community Association

## Village Center Master Plan 2012

### **Our Purpose**



The Howard County Council amended its developmental regulations and passed Council Bill 29-2009 which allows each village to develop a Village Center Community Plan.

In addition, CB29-2009 allows the owner of any portion of a village center in the New Town zoning district to petition to amend certain ap-

proved development plans for the owner's properties and establishes public notice, information, and justification requirements for such petition. It also establishes standards to be used by the Zoning Board in evaluating and considering these petitions. This regulation defines a village center as a mixed-use development in the New Town district that is designed to be a "community focal point and gathering place for the surrounding village neighborhoods."

This plan is intended to provide guidance from the Village of Long Reach to the County and developers on the vision and planning concepts that are desired by the Long Reach Community Association as the village area chances over time. It is anticipated that this plan will be referred to as property improvements and development proposals are considered and to help guide decision-making about appropriate uses and design issues in the village area.

Table of Conten	its
Purpose	1
Vision	2
Goals	4
Boundaries	5
The Parcels	7
Plan	9
Acknowledgements	16

#### **OVERVIEW**

- Our Purpose
- The Vision
- Village History
- Goals
- Boundaries
- The Plan
- Acknowledgements

This report is meant to be used as a guide. For the most part, our master plan covers only our vision. It is premature to put in details of a design plan when there is no redevelopment in the near future. We would want a design that is current with the industry standards and meets the needs of the community at the time when we are actually working with a redevelopment of the village center. We have however, included low and no cost options that could be done now.

Association
8775 Cloudleap Court
Columbia MD 21045

Phone: 410/730-8113


(Baltimore)

301/596-3265 (Wash)

Fax: 410/730-5882 Email: info@longreach.org Web: www.longreach.org



Long Reach
The Village With A
Heart!



To view this plan on the web go to www.longreach.org

## **The Vision**

he Long Reach Board of Directors feels that in order for village centers to be viable we must look at new interpretations of the role of the village center so that it not only serves our residents but also embraces a more global audience. More than most other village centers, Long Reach is surrounded by many retail choices. Our village center is in a prime location as evidenced by all the surrounding retail development.

Due to all the nearby retail, we question whether the concept of the Long Reach Village Center is sustainable as a predominatly neighborhood retail center. Does the village center need to include other concepts?

We are poised to accommodate businesses that wish to take advantage of this location but do not fit the big box store model. Any redevelopment needs to leverage the surrounding retail to benefit the village center. We support unique destination retailers as well as the usual village center mix of retail stores. For example, due to the surfeit of nearby grocery stores, we encourage a targeted market type of store that would not compete with but compliment a high-end market like Wegmans and traditional markets like Giant and Safeway in place of a conventional grocery store.

Long Reach is not adverse to a mixed-use approach to any redevelopment of the village center noting that the commercial, residential and recreational use must be proportionately divided with the main emphasis on the commercial and recreational components.

We want to see our village center set the standard for what a village center should and can be in the 21<sup>st</sup> century.



## **Our History**

of Directors. Stonehouse, our community center is located in the Long Reach Village Center. The Columbia assessment contributes about one-third of our funding and our own activities generate the remaining two-thirds.

Long Reach is the largest and one of the oldest of 10 villages that make up the new town of Columbia, Maryland. Our village comprises four neighborhoods: Jeffers Hill, Kendall Ridge, Locust Park and Phelps Luck. From our start in 1971, we have grown to more than 17,000 people living in 6,108 households. Long Reach Community Association is the nonprofit organization that governs and represents our village. Both property owners and residents of Long Reach are members of the Association and elect a five-member Village Board and council representative to the Columbia Board

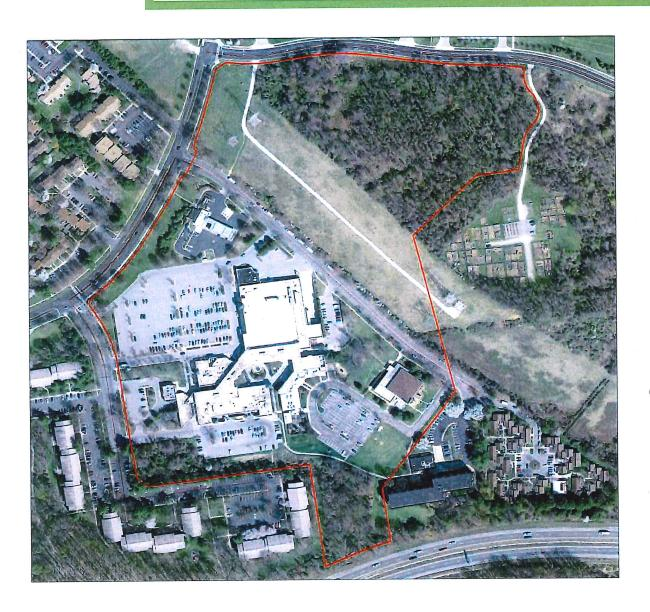
A town meeting in 1972 yielded a resident opinion poll that established an "arts & crafts center" as the Village's recreational center. In July 1974, Antioch University's Visual Art Center opened. The Columbia Association currently operates its Art Center in the building. In September 1974, Stonehouse, the Village Community Center, opened. Earlier in that year in April, the Long Reach Village Center opened offering the residents a near-by place to shop. The Village Center was renovated in 1998. Stonehouse is the non-profit, multipurpose Community Center for the Village of Long Reach.

### Our Goals for the Master Plan



- Support commercial success for the village center owners and merchants
  - · Make the village center a destination point for shoppers.
- Make the village center a vital part of the Long Reach residents lives.
  - · Improve the connectivity of the village center to surrounding shopping areas, and Blandair Park by improving & increasing the public walkways/pathways and bicycle paths/lanes.
    - \* Ensure that adequate public transportation sites are included in any future redevelopment plans.
- Retain and enhance the current assets Stonehouse, the CA Art Center, Interfaith Center (Celebration Church) site, the 5+/- acres of open space

### **Village Center Boundaries**




The Village Center is
loosely bounded by
Tamar Drive on the west,
Cloudleap Court on the south,
Old Dobbin Road and Foreland
Garth on the north, with the
eastern boundary ending at the
Longwood House, Shalom
Square, and Lazy Hollow
Apartment properties.



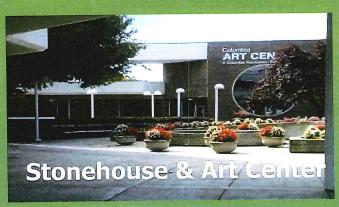
To view this plan on the web go to www.longreach.org

# Recreational Sites (within a 3 mile radius)

- · Blandair Park
- · Centennial Park
- · Rockburn Branch Park
  - · Lake Elkhorn
- · Downtown Lakefront
  - · Symphony Woods
- · Meadowbrook Park
- · Sewells Orchard Park
  - · Jackson Pond
- The 4 CA Outdoor Pools
- The potential for another 5 acre
   recreational area within the Village Center Boundaries




# The Parcels





### Surrounding Growth Since 1970

- Benson Business & Restaurant Park (1990)
- **Dobbin Center** (Walmart, Banks, Medical Offices, Gas Stations, Multiple Restaurants, etc.)
- Columbia Crossing I & II (Target, Banks, Pier One, Book Store, Joann Fabrics, Pet Box Store, Old Navy, Gas Station, Multiple Restaurants, etc.)
- Snowden Square (B.J's, Home Depot, Pet Box Store, Michael's, Hobby Lobby, DSW, Gas Station, Banks, Multiple Restaurants, etc.)
- Gateway Overlook (Costco, Trader Joe's, Lowes, Liquor Store, Multiple Restaurants, Royal Farms, etc.)
- Columbia Palace (Giant Food, Multiple Restaurants, Gas Station, Banks, Royal Farms, Office Buildings, etc.)
- Oakland Mills Village Center (Food Lion, Bank, Restaurants, Various Village Center Merchants)
- Intersection of Snowden River Parkway/108 (Multiple Restaurants, Elder Care Facility, Hotel, Gas Station)
- Long Gate Shopping Center (Safeway, Various National Chain Stores, Bank, Gas Station, Multiple Restaurants, etc.)
- Wegman's



### THE PLAN

#### LONG REACH VILLAGE CENTER

Plan must incorporate the four (4) components as defined in the Ho. Co. Zoning Regulations that make up a village center.

#### #1

An outdoor public village green, plaza or square which has both hardscape and softscape elements which should be designed to function primarily as a pedestrian-oriented promenade connecting the various village center buildings and shall include public seating features.

#### #2

Stores, shops, offices or other commercial uses which provide opportunities to fulfill the day-to-day needs for the village residents, such as food stores, specialty stores, service agencies, financial institutions, personal services, medical services and restaurants.

### #3

Space for community uses and/or institutional uses.

#### #4

If appropriate, to support and enhance other uses in the village center, residential uses

## Commercial/Retail/Residential Uses

All new development must recognize that the retail component is the most important part of any redesign of the village center.

While Long Reach is not adverse to a mixed-use approach to any redevelopment of the village center, we feel that a strong emphasis should be placed on the retail portion in a way that will enhance the daily lives of Long Reach's and the surrounding neighborhoods' residents.

If done correctly, the use of a housing component in the village center could help attract a unique variety of vendors to enhance the shopping experience. It would also increase foot traffic and provide a vibrancy to the village center.


The final piece of a redesign must include the community/recreational component. The Village Center is home to Stonehouse and the CA Art Center. The Interfaith Center houses the Celebration Church. The village is fortunate to have an undeveloped 5 +/- acre open space parcel that could be used to enhance any redevelopment plan for the Village Center.




Wayfinding signage on nearby roadways as well as adequate signage in the village center property




Adequate Parking




plantings.



## **Current Community Uses**



- . Stonehouse the Long Reach
  Community Center
  - . CA Art Center
- . Interfaith Center (Celebration Church)
- . Howard County Police Substation



#### To view this plan on the web go to www.longreach.org

### **Outdoor Public Spaces**

Any redevelopment plan should include a Plaza component within the design to encourage community engagement and provide an aesthetic element to the design.

Due to the CA Art Center's unique presence within the village center, space should be designated in any redesign for exterior art work displays.

Consideration should be given to developing the 5 +/- acres of open space for recreational use.



- •There are currently 2 Howard Transit bus stops on the property. Ensure that public transportation sites are included in any future redevelopment plans.
- •Improve the connectivity of the village center to surrounding shopping areas, and Blandair Park by improving & increasing the public walkways/pathways and bicycle paths/lanes.
- •There are bike racks at various locations around the village center and need to be included in any future re-development to encourage the use of alternate means of transportation.

# Acknowledgments

he Long Reach Village Board appointed a committee to develop a Village Center Master Plan for the Long Reach Village Center. We would like to thank them for their time and expertise.

#### **Master Plan Committee Members**

Paul A. Bernard

Edward T. Coleman

Henry F. Dagenais

James P. Howard II

### **Long Reach Board of Directors**

Karen S. Hitcho, Chair

Josh Friedman, Vice Chair

Nina Basu

Charles Nibbana

William A. Taylor



### HOWARD COUNTY DEPARTMENT OF PLANNING AND ZONING

3430 Courthouse Drive

Ellicott City, Maryland 21043

410-313-2350

Voice/Relay

Valdis Lazdins, Director

FAX 410-313-3467

April 25, 2017

#### Long Reach Village Center Timeline

Key Dates and Planned Schedule

#### 2014

- March 5, 2014 Adoption of Council Resolution 22-2014 declaring Long Reach Village Center a blighted urban renewal area
- October 21, 2014 County purchase of first portion of 7.7 acre property within LRVC

#### 2015

- February 20, 2015 County purchase of second portion of 7.7 acre property within LRVC
- April 30, May 28, June 11, September 17, and November 10, 2015 five meetings to Reimagine LRVC with the community
- November 20; 2015 draft Reimagine Long Reach Village Center plan completed

#### 2016

- April 14, 2016 Chartwell Enterprises selected as the County's real estate advisor for multiple projects including LRVC
- June 9, 2016 signed contract with Chartwell Enterprises as the County's exclusive real estate advisor
  in the marketing and sale of the LRVC via an Request for Proposal (RFP) process
- July 8, 2016 County Council passed a Resolution designating Long Reach as a Sustainable Community
- October 7, 2016 proposed Reimagine Long Reach Village Center plan completed
- November 16, 2016 Council completed review of RFP
- December 6, 2016 Long Reach named a Sustainable Community by Maryland Department of Housing and Community Development
- December 12, 2016 RFP issued

#### 2017

- January 10, 2017 Industry Day at LRVC for interested developers
- March 1, 2017 development proposals due
- March 13, 2017 LRVC RFP Evaluation Committee meets for the first time to review proposals; the committee met six times from March 13-April 19
- March 20-21, 2017 RFP Evaluation Committee interviews with short-listed firms
- March 31, 2017 Price proposal discussions with firms short-listed after interviews
- April 4, 2017 request for Best and Final Offers (BAFOs) sent to firms short-listed after interviews
- April 13, 2017 Best and Final Offers (BAFOs) due from firms short-listed after interviews
- April 19, 2017 RFP Evaluation Committee met to discuss a recommendation of a preferred proposal for the County Executive
- April 24, 2017 Recommendation from RFP Evaluation Committee presented to County Executive
   Planned Schedule Urban Renewal and Sale
  - April 28, 2017 Letter of Intent (LOI) executed between County and preferred development team
  - May 2, 2017 Public announcement of preferred development proposal

- May 4, 2017 Planning and Zoning posts technical staff report providing review and recommendations regarding the plans for the urban renewal project (the conceptual redevelopment described in the preferred development proposal)
- May 18, 2017 Planning Board will review the plans for the urban renewal project (the conceptual redevelopment described in the preferred development proposal)
- May 25, 2017 County Executive pre-files a resolution to the County Council to approve the Urban Renewal Project and a resolution to authorize sale of the property
- June 4, 2017 (or earlier) per urban renewal law, the Council public hearing must be advertised in a newspaper at least 15 days prior to meeting, and must give time, place and date of hearing and an opportunity for the public to review the plans for the urban renewal project
- June 19, 2017 County Council public hearing on the urban renewal project and sale of property
- July 3, 2017 Council votes on urban renewal project and sale of property
- August 31, 2017 Purchase and Sale Agreement (P&SA) executed between County and preferred development team
- September-December, 2017 Developer's due diligence period
- January 2018 (or first quarter 2018) closing on sale of property

#### Planned Schedule - Major Village Center Redevelopment Process

- Step 1: Village Center Community Planning Process
  - September, 2017 Notice of Intent to develop filed with Village Board and Planning and Zoning (at least 60 days prior to first pre-submission community meeting)
  - November, 2017 First pre-submission community meeting
  - December, 2017 Second pre-submission community meeting (at least 30 days after first presubmission community meeting)
  - First or second quarter 2018 (after closing on sale of property) Design Advisory Panel (DAP) meeting
- Step 2: Zoning Process to amend Preliminary Development Plan (PDP)
- Step 3: Land Development Process
- Second quarter 2020 targeted occupancy date for first phase of uses in development plan



#### HOWARD COUNTY OFFICE OF COUNTY EXECUTIVE

3430 Court House Drive ■ Ellicott City, Maryland 21043 ■ 410-313-2013

Allan H. Kittleman Howard County Executive akittleman@howardcountymd.gov www.howardcountymd.gov FAX 410-313-3051 TDD 410-313-2323

April 26, 2017

The Honorable Jon Weinstein Chairperson, Howard County Council 3430 Courthouse Drive Ellicott City, MD 21043

Dear Chalrperson Weinstein:

It is with great pleasure that I present to you the enclosed plans for the revitalization of the Long Reach Village Center (LRVC). The enclosed plans include the LRVC RFP Evaluation Committee's preferred development proposal to revitalize the LRVC. This proposal received a unanimous vote of support from the seven-member committee comprised of community members and representatives from the County Administration, Department of Planning and Zoning, and Department of Public Works. The committee determined that of all the redevelopment proposals received, this proposal most closely met the community's revitalization goals in accordance with the Reimagine Long Reach Village Center Plan. In addition, community representatives noted that the development proposal also conforms with the goals of the 2012 Long Reach Community Association Village Center Master Plan.

As you know, the County purchased 7.71 acres within LRVC in 2014 and 2015 under the County's Urban Renewal Law for the purpose of revitalizing the property. During 2015, the County held a series of meetings to seek input from residents about revitalization. Over 350 residents and other stakeholders participated in the revitalization planning process. This community outreach effort culminated with the preparation of the Reimagine Long Reach Village Center Plan. The plan documented the objectives for revitalization of the LRVC, potential land uses, and potential techniques to facilitate revitalization.

With the Reimagine plan in place, the County secured a real estate services firm to help support efforts to revitalize the LRVC. In December 2016, the County released a request for proposals (RFP) to redevelop LRVC and on March 1, 2017, four proposals were received from the development community in response to the RFP. An evaluation committee, which included three members from the community (a village board member selected by the Long Reach Village Board, a Long Reach business owner selected by the County Administration, and a village board member and Columbia Association representative selected by Councilman Ball) and four County representatives, reviewed and scored each proposal. It is important to note the heavy community involvement that has been a part of this nearly two-year process. I also appreciate you and your colleagues review of the RFP and particularly Councilman Calvin Ball's participation in the planning process and in appointing a community member to serve on the LRVC RFP Evaluation Committee.

The committee met multiple times and conducted interviews to vet all proposals received and unanimously selected the attached preferred proposal, submitted by Orchard Development. The proposal includes planned land uses, demolition, redevelopment, and future zoning changes that would be required to develop the project. The

proposal further describes how this project will meet the Reimagine plan's objectives in the areas of economic sustainability, connectivity, community spaces and building and site design. Also attached is the Reimagine Long Reach Village Center Plan so that you may review the proposal in the context of the Reimagine plan's objectives.

I highly recommend that the conceptual redevelopment described in the preferred development proposal serve as the urban renewal project to revitalize the LRVC, and look forward to advancing the project through the review and approval process. In accordance with Section 13.1106 of the Urban Renewal Law, I formally request that the Council submit the enclosed plans to the Department of Planning and Zoning (DPZ) and to the Planning Board for review and recommendation. Considering the busy Planning Board docket over the next three months, DPZ has reserved a Planning Board meeting date on May 18, 2017. As such, the Department of Planning and Zoning will need to complete and post their review and recommendations by May 4, 2017. Following the Planning Board meeting, I will ask Council to consider a resolution to approve the conceptual redevelopment described in the preferred proposal as the urban renewal project and authorize sale of the County's 7.71 acres to support this project's development. Considering that DPZ has been involved in the development of the Reimagine Plan as well as review of development proposals, DPZ staff has already begun its analysis and expects to complete the Technical Staff Report by May 2, 2017, when the County, along with the RFP Evaluation Committee will hold a public announcement to share the preferred development proposal with stakeholders.

With a scheduled May 18 Planning Board consideration, it is my hope to submit a Resolution to the County Council for June consideration, prior to the August, 2017 legislative recess in anticipation of finalizing the sale of the property before or during Q1, 2018. It is important that this timeline be maintained as an expression of the County's firm commitment to both the community and the development team that revitalization of LRVC is a priority. This will ensure that the development team can deliver its first use for the property by Q2 of 2020. In addition, the development team is prepared to take ownership and manage the Village Center effectively and to the benefit of the community, something that the committee considered in its decision as well. I greatly appreciate your efforts to help us with this process and keep this critical project moving.

I am very proud to support this recommendation from the committee and am pleased at the level of collaboration and cooperation that stakeholders such as the Long Reach Village Association, Columbia Association and the development community have demonstrated. This proposed Urban Renewal Project will truly be a community-inspired redevelopment — from the plan conception phase all the way to project approval. Thank you for your continued support of the revitalization of the Long Reach Village Center. If you have any questions as you review the materials, please do not hesitate to contact me or my staff for assistance.

Sincerely

Allan H. Kittleman County Executive

#### **Enclosures:**

- 1. RFP Committee Recommendation
- 2. Reimagine Plan Developed through Community Meetings
- 3. 2012 Long Reach Village Center Master Plan
- 4. List of key dates and planned schedule

	Amendmentto Council Resolution No. 98-2017		
		Calvin Ball Mary Kay Sigaty Jennifer Terrasa	Legislative Day No: 10  Date: 7/3/17
			Amendment No/
	•	mendment clarifies the Zo ng Reach Village Center).	oning Board's role in approving the potential redevelopment of
1		On page 2, strike lines 15	5-21, in their entirety.
2			
3	On pag	e 4, immediately following	ng line 3, insert the following:
4		"AND BE IT FURTHE	R RESOLVED, that all aspects of the urban renewal plan,
5	includi	ng but not limited to the r	residential units, square footage of space, and site layout will be
6	determi	ined by the Zoning Board	I through the Major Village Center Redevelopment Process,
7	includi	ng the Village Center bou	undaries, the design guidelines for the Village Center, a concept
8	plan, ar	nd minima, maxima, prec	sise values, and specific requirements concerning, but not limited
9	to, Vill	age Center Amenity Area	as, building heights, parking, density, and permitted uses pursuant
10	to Secti	ion 125.0.J.5.d. of the Ho	oward County Zoning Regulations, and the approval of the urban
11	renewa	l project for the Long Rea	ach Village Center does not require, dictate, preordain or imply
12	any dec	cision or action by the Zo	ning Board.".
13			
14			
15			
16			
17			FANLED Dession John and

### Amendment Z to Council Resolution No. 98-2017

BY:	Chairperson at the request
	of the County Executive

Legislative Day No. 10 Date: July 3, 2017

Amendment No. \_\_\_\_

#### (This amendment:

- 1. Changes terminology to use the word "affiliate" instead of "subsidiary" in certain instances; and
- 2. Makes a technical correction to clarify that approval is in accordance with the Resolution in addition to the Exhibits.)
- Strike "subsidiary" and substitute "<u>affiliate</u>" in the following instances:
- 2 1. On page 3, in line 18; and
- 3 2. On page 3, in line 23.

4

On page 3, in line 28, after "B" insert "and this Resolution".

MILE

CHARLES

1